FILES FOR RECORD

JUL Zi 1 26 in 33

SALUE A MAITH CLERK & JOURT COPY

Electronically Updated 01/15/2008 to include all Supplements and Amendments

All Amendments are identified by the County book, volume and page number

DECLARATION
OF
COVENANTS, CONDITIONS AND RESTRICTIONS

EMERALD POINTE

Records 13 27 July 19 93 Vol. 739 203 sentitled

Oconce Count :

DRAWN BY AND MAIL TO: Parker, Poe, Adams & Bernstein 101 West St. John Street, Suite 203 Spartanburg, SC 29306

INDEX

TO DECLARATION OF COVENANTS, CONDITIONS AND RESTRICTIONS EMERALD POINTE

	Page
STATEMENT OF PURPOSE	1
NOTICE T	_
ARTICLE I	2
DEFINITIONS	2
	2
Section 1 - Additional Property	2
Section 2 - Amenity Area	2
Section 3 - Articles of Incorporation	3
Section 4 - Association	3
Section 5 - Board of Directors	3
Section 6 - Boatslip Lots	3
Section 7 - Boatslip Path	3
Section 8 - Boatslips	3
	3
	3
Section 10 - Cabana	3
Section 11 - Common area or Common Areas	3
Section 12 - Declarant	4
Section 13 - Development	4
Section 14 - Entrance Monument	4
Section 15 - Lot or Lots	4
Section 16 - Map	4
Section 17 - Member	4
Section 18 - Mortgage	4
Section 19 - Mortgagee	4
Section 20 - Non-Boatslip Lots	4
Section 21 - Owner	4
Section 22 - Parking Areas	5
Section 23 - Pier or Piers	5
Section 24 - Pool	5
Section 25 - Proporty	5
Section 25 - Property	5
Section 26 - Public Roads	5
Section 27 - Subdivision	5
ARTICLE II	5
PROPERTY SUBJECT TO THIS DECLARATION AND WITHIN	
THE JURISDICTION OF THE ASSOCIATION	5
Section 1 - Property	r
Section 2 - Additions to the Property	5

ARTICLE III	6
PROPERTY RIGHTS	6
Section 1 - Ownership of Common Areas Section 2 - Owners' Rights to Use and Enjoy	6
Common Areas	6 7
ADTICLE III	_
ARTICLE IV	
THE ASSOCIATION	7
Section 1 - Membership Section 2 - Classes of Lots and Voting Rights.	7
Section 3 - Relinquishment of Control 54 Section 4 - Availability of Documents	8
Section 5 - Management Contracts	8
Section 6 - Maintenance	8
Section 7 - Reserve Fund	10
Section 8 - Piers, Boatslips and Boatslip	
Path	10
ARTICLE V	12
COVENANT FOR ANNUAL AND SPECIAL ASSESSMENTS	12
Section 1 - Creation of the Lien and Personal Obligation for Annual, Special, and	1
Special Individual Assessments	12
Section 2 - Purpose of Annual Assessments	12
Section 3 - Payment of Annual Assessments; Due Dates	13
Section 4 - Maximum Annual Assessment	13
Section 5 - Special Assessments for Capital	
Improvements Section 6 - Special Individual Assessments	14
Section 7 - Assessment Rate	15
ARTICLE VI	15
COVENANT FOR BOATSLIP AND SPECIAL BOATSLIP ASSESSMENT	15
Section 1 - Creation of the Lien and Personal	
Obligation for Boatslip and Special	
Boatslip Assessments	15
Due Dates	12

Section Section	4 - Maximum Boatslip Assessment 5 - Special Assessments for Boatslip	. 17
	Improvements	18
Section	6 - Assessment Rate	18
ARTICLE VII.		19
GENERAL AS	SSESSMENT PROVISION	19
Section	1 - Certification Regarding Assessments	19
Section	<pre>2 - Effect of Nonpayment of Assessments;</pre>	
	Remedies of the Association	19
Section	3 - Subordination of the Lien to	
	Mortgages	
ARTICLE VIII	[20
DECEDICATO	and a	
RESTRICTIO	ONS	20
Section	l land Has Duilding Mana and	
pection	<pre>1 - Land Use , Building Type and Residential Restrictions</pre>	20
Section		20
Section	3 - Building Construction and Quality	20 21
Section		21
beetion	Materials	21
Section		21
Section	6 - Minor Setback Violations	22
Section		22
Section	The state of paparity of both!	22
Section	9 - Stormwater Drainage Easement	23
	10 - Entrance Monument Easement	23
Section	11 - Fences and Walls	23
Section	12 - Signs	23
Section	13 - Antennas; Satellite Dishes or Discs.	23
Section	14 - Lot Maintenance; Trash Disposal	24
Section	15 - Offstreet Parking; Off Water Boat	
	Storage	24
Section	16 - Sewage Disposal	24
Section	17 - Nuisances	24
Section	18 - Diligent Construction	25
Section	19 - Public Water System	25
Section	20 - Removal of Trees and Other	
	Vegetation	26
Section	21 - Marina Toilets	26
Section	22 - Docks, Piers and Boat Houses	27
አውሞተራ፣ ድ ፕፕ	•	
MKIICUE IA	• • • • • • • • • • • • • • • • • • • •	27
INSIDANCE		
INDONANCE.	• • • • • • • • • • • • • • • • • • • •	27
Section	1 - Board of Directors	2 77
20001011	- Dura of Directors	27

Section 2 - Premium Expense	29
Section 3 - Special Endorsements	29
Section 4 - General Guidelines	29
Section 5 - Owner's Personal Property	29
	,
ARTICLE X	30
RIGHTS OF MORTGAGES	30
Section 1 - Approval of Mortgages	30
Section 2 - Additional Rights	31
Section 3 - Books and Records	31
Section 4 - Payment of Taxes and Insurance	31
Deceron 4 - Payment of Taxes and Insurance	
Premiums	31
ARTICLE XI	2.1
	31
CONDEMNATION	31
Section 1 - Partial Taking Without Direct Effect	
on Total	
on Lots	32
Section 2 - Partial or Total Taking Directly	
Affecting Lots	32
Section 3 - Notice to Mortgagees	33
ADTICIE VII	
ARTICLE XII	33
CEMEDAL DROULGIONS	
GENERAL PROVISIONS	33
Section 1 - Enforcement	33
Section 2 - Severability	34
Section 3 - Amendment	34
Section 4 - Term	
500010M 4 - 161M	34
Exhibit "A" - Articles of Incorporation	

for Emerald Pointe Owners Association, Inc.

Exhibit "B" - Bylaws for Emerald Pointe Owners Association, Inc.

Exhibit "C" - Piers and Boatslips

Exhibit "D" - Erosion Control Practices

DECLARATION OF COVENANTS, CONDITIONS AND RESTRICTIONS

EMERALD POINTE

THIS DECLARATION OF COVENANTS, CONDITIONS AND RESTRICTIONS ("Declaration") is made this _____ day of _____, 1993 by CRESCENT RESOURCES, INC. (formerly Crescent Land & Timber Corp.), a South Carolina corporation, hereinafter referred to as "Declarant". All capitalized terms used herein shall have the meanings set forth in <u>Article I</u>, <u>Section 1</u> or elsewhere in this Declaration.

STATEMENT OF PURPOSE

Declarant is the owner of certain property located in Oconee County, South Carolina, which is more particularly described on that certain map recorded in Map Book _____, Page ____ in the Office of the Oconee County Clerk of Court. Declarant desires to create on the property shown on that map an exclusive residential community of single-family residences to be named EMERALD POINTE (the "Development").

Declarant 'desires to ensure the attractiveness the Development, to prevent any future impairment thereof, prevent nuisances and enhance the value and amenities of all properties within the Development, and to provide for the maintenance and upkeep of the Common Area within the Development, including, but not limited to the Amenity Area, which shall include the Cabana, Pool, Boatslip Path and Parking As part of such Common Area, Declarant desires to construct and provide for the maintenance and upkeep of a lighted Entrance Monument to be located at the entrance to the Development, which Entrance Monument will be for the common use and benefit of all Owners. In addition, as part of such Common Declarant desires to construct Piers, containing Boatslips, over the waters of Lake Keowee and adjoining a portion of the Development. The Piers and Boatslips will be for the common use and benefit of Owners whose property does not adjoin the waters of Lake Keowee or as otherwise provided in this Declaration, and to provide for the maintenance and upkeep of such Piers, Boatslips and the portion of the Development adjoining them.

Declarant desires to provide for a system whereby the Owners will pay for the maintenance and upkeep of the common areas; provided, however, that maintenance and upkeep of the Piers, Boatslips and Boatslip Path will be paid for only by Owners in the Development who are entitled to the use of a Boatslip. Owners in the Development who are not entitled to the use of a Boatslip will pay only for the cost of maintenance and upkeep of the Entrance Monument and Amenity Area and such

other Common Area as such Owners are entitled to use and enjoy but such Owners will not be entitled to the use and enjoyment of the Piers, Boatslips and Boatslip Path.

To these ends, Declarant desires to subject the real property described herein to the covenants, conditions, restrictions, easements, charges and liens hereinafter set forth, each and all of which is and are for the benefit of said property and each owner thereof.

Declarant further desires to create an organization to which will be delegated and assigned the powers of owning, maintaining and administering the Common Area, administering and enforcing the covenants and restrictions contained herein, and collecting and disbursing the assessments and charges hereinafter created, in order to efficiently preserve, protect and enhance the values and amenities in the Development, to ensure the residents' enjoyment of the specific rights, privileges and easements in the Common Area, and to provide for the maintenance and upkeep of the Common Areas and amenities.

To that end the Declarant has or will cause to be incorporated under South Carolina law, pursuant to the Articles of Incorporation attached hereto as Exhibit "A" and incorporated herein by reference, EMERALD POINTE OWNERS ASSOCIATION, INC., as a non-profit corporation for the purpose of exercising and performing the aforesaid functions, said corporation to be governed by the Bylaws attached hereto as Exhibit "B" and incorporated herein by reference.

NOW, THEREFORE, Declarant, by this Declaration, does declare that all of the property described herein is and shall be held, transferred, sold, conveyed and occupied subject to the covenants, conditions, restrictions, easements, charges and liens set forth in this Declaration, which shall run with the real property described herein and be binding on all parties owning any right, title or interest in said real property or any part thereof, their heirs, successors and assigns, and shall inure to the benefit of each owner thereof.

ARTICLE I

DEFINITIONS

Section 1. "Additional Property" shall mean and refer to additional real estate lying contiguous or adjacent to the Property which may be made subject to the terms of this Declaration in accordance with the provisions of Article II, Section 2 of this Declaration.

Section 2. "Amenity Area" shall mean and refer to that land designated as "COMMON OPEN SPACE" on the Map, together with the Cabana, Pool, Boatslip Path and Parking Area to be

constructed thereon in accordance with the terms of this Declaration.

Section 3. "Articles of Incorporation" shall mean and refer to the Articles of Incorporation for the Association attached as Exhibit "A" hereto and incorporated herein by reference.

Section 4. "Association" shall mean and refer to EMERALD POINTE OWNERS ASSOCIATION, INC., a South Carolina non-profit corporation, its successors and assigns.

<u>Section 5</u>. "Board of Directors" shall mean and refer to the Board of Directors of the Association, which shall be elected and shall serve pursuant to the Bylaws.

Section 6. "Boatslip Lots" shall mean and refer to those Lots in the Development which have, as an appurtenance to the Lot, the right to use a Boatslip, whether acquired by deed from Declarant or other conveyance as more particularly set forth in Article IV, Section 8 of this Declaration.

Section 7. "Boatslip Path" shall mean and refer to the path to be constructed by Declarant over certain portions of the Amenity Area to be used for access by Boatslip Lot Owners to the Boatslips which are to be constructed adjacent to the Amenity Area as set forth on Exhibit "C" attached hereto and incorporated herein by reference.

Section 8. "Boatslips" shall mean and refer to the twelve (12) boatslips over the waters of Lake Keowee, which Boatslips are designated as Boatslips 1 through 12 on Exhibit "C" attached hereto and incorporated herein by reference, together with any additional boatslips which Declarant may cause to be constructed in accordance with the terms of Article II, Section 2 of this Declaration, and which Boatslips are more particularly addressed in Article IV and Article VI of this Declaration.

<u>Section 9</u>. "Bylaws" shall mean and refer to the Bylaws for the Association attached as Exhibit "B" hereto and incorporated herein by reference.

Section 10. "Cabana" shall mean that approximately 850 square foot building to be constructed within the Amenity Area for the common use and enjoyment of all of the Owners.

Section 11. "Common Area" or "Common Areas" shall mean and refer to the Amenity Area (including the Cabana, Pool, Boatslip Path and Parking Area), Piers, Boatslips, Entrance Monument and Public Roads (prior to their acceptance for maintenance by the Oconee Public Works Department or other governmental entity), collectively, and any other property shown and designated on

the Map as "Common Area," "Common Open Area," "Common Open Space" or "COS". The Common Areas shall be owned by the Association for the common use, benefit and enjoyment of the Owners; provided, however, that only the Owners of Boatslip Lots shall be entitled to the use, benefit and enjoyment of the Piers, Boatslips and Boatslip Path, subject to individual Boatslip Lot Owners' exclusive rights to use specified Boatslips.

Section 12. "Declarant" shall mean and refer to Crescent Resources, Inc., its successors and assigns.

Section 13. "Development" shall mean and refer to EMERALD POINTE, a single-family residential development proposed to be developed on the Property by Declarant.

Section 14. "Entrance Monument" shall mean and refer to the easement area reserved and granted by Declarant in Article VIII, Section 10 of this Declaration, over the parcel labeled "COS" on the Map and the stone monument and entrance sign located on such easement, together with lighting, irrigation system, landscaping and other improvements to be constructed on such easement, to be used as an entryway for the Subdivision, and for the purposes set forth in Article VIII, Section 10.

Section 15. "Lot" or "Lots" shall mean and refer to the separately numbered parcels depicted on the Map, which Lots do not include the Common Area.

Section 16. "Map" shall mean and refer to (i) the map of EMERALD POINTE Subdivision recorded in Map Book ____, Page ___ in the Office of the Clerk of Court for Oconee County, South Carolina, (ii) any maps of Additional Property, Piers or Boatslips, whether recorded separately or as part of this Declaration or any supplement or amendment to this Declaration and (iii) any revisions of such map or maps recorded in such Office.

Section 17. "Member" shall mean and refer to every person or entity who holds membership in the Association.

Section 18. "Mortgage" shall mean any mortgage or deed of trust constituting a first lien on a Lot.

<u>Section 19</u>. "Mortgagee" shall mean the owner and holder of a Mortgage at the time such term is being applied.

<u>Section 20</u>. "Non-Boatslip Lots" shall mean and refer to those Lots in the Development which do not have as an appurtenance thereto the right to use a Boatslip.

Section 21. "Owner" shall mean and refer to the record owner, whether one or more persons or entities, of a fee simple

title to any Lot, including the Declarant if it owns any Lot, but excluding those having such interest merely as security for the performance of an obligation.

Section 22. "Parking Area" shall mean and refer to the paved parking lot to be constructed upon and over the Amenity Area for the common use, benefit and enjoyment of all of the Owners, to provide parking for the Owners, their families, guests and invitees in connection with their use of the Amenity Area, Pier and Boatslips.

Section 23. "Pier" or "Piers" shall mean and refer to that certain pier or piers, containing the Boatslips, which may be constructed over the waters of Lake Keowee, including the Pier shown on Exhibit "C" attached hereto and incorporated herein by reference, together with any additional Piers which Declarant may cause to be constructed in accordance with the terms of Article II, Section 2 of this Declaration and which Piers are more particularly addressed in Article IV, Section 8 of this Declaration.

Section 24. "Pool" shall mean and refer to that swimming pool to be constructed by Declarant within the Amenity Area for the common use and enjoyment of all of the Owners.

Section 25. "Property" shall mean and refer to the property shown on the Map, including the Lots and Common Area, and Public Roads (prior to such roads being accepted for public maintenance by the Oconee Public Works Department or other governmental entity), together with any leasehold interest which the Association has or may hereafter acquire in any property adjacent to the Development (including, but not limited to, any leases of any submerged land lying within the bed of Lake Keowee).

Section 26. "Public Roads" shall mean and refer to all roads and cul-de-sacs in the Subdivision dedicated to the public and shown on the Map, all to be maintained by the Association (subject to reimbursement from Declarant as set forth in Article IV, Section 6 of this Declaration) until accepted for public maintenance by the Oconee Public Works Department or other governmental entity.

<u>Section 27</u>. "Subdivision" shall mean and refer to EMERALD POINTE Subdivision, as the same is shown on the Map.

ARTICLE II

PROPERTY SUBJECT TO THIS DECLARATION AND WITHIN THE JURISDICTION OF THE ASSOCIATION

Section 1. Property. The real property which is and shall be held, transferred, sold, conveyed and occupied subject to

this Declaration, and which is and shall be within the jurisdiction of the Association, is located in Oconee County, South Carolina and is the Property, as defined above and as more particularly described and shown on the Map.

Section 2. Additions to the Property.

- Declarant may cause Additional Property to be made subject to the terms and scheme of this Declaration by filing a Supplemental Declaration in the Office of the Clerk of Court for Oconee County, containing a description of the Additional Property and a statement by the Declarant of its intent to extend the operation and effect of this Declaration Additional Property. Declarant may also cause additional Boatslips adjacent to any Additional Property to be constructed and made subject to the terms and scheme of this Declaration by the Filing of a Supplemental Declaration describing the number of Boatslips to be added and a statement by Declarant of its intent to extend the operation and effect Declaration to the additional Boatslips. Notwithstanding the foregoing, the covenants and restrictions established herein as applied to or imposed upon the Additional Property may be altered or modified by the Supplemental Declaration as provided in Subparagraph (b) below.
- (b) Any Supplemental Declaration may contain complementary additions to the covenants and restrictions contained herein as may be necessary in the judgment of the Declarant to reflect the different character of the Additional Property. In no event, however, shall any Supplemental Declaration revoke, modify or add to the covenants and restrictions contained herein with respect to the Property, nor revoke, modify, change or add to the covenants and restrictions established by previously filed Supplemental Declarations, without meeting the requirements for Amendment set forth in Article XII, Section 3 of this Declaration.

ARTICLE III

PROPERTY RIGHTS

Section 1. Ownership of Common Areas. Declarant shall convey to the Association the Common Areas to be owned by the Association. Notwithstanding the recordation of any Map or any other action by Declarant or the Association, all Common Areas shall remain private property and shall not be considered as dedicated to the use and enjoyment of the public.

Section 2. Owners' Rights to Use and Enjoy Common Areas. Each Owner shall have the non-exclusive easement and right to use and enjoy the Common Areas which shall be appurtenant to and shall pass with the title to his Lot, subject to the following:

(a) the right of the Association to promulgate and enforce reasonable regulations governing the use of the Common Areas to insure the availability of the right to use the Common Areas to the Owners and the safety of all Owners on the Common Areas;

- (b) the right of the Association to suspend the voting rights of an Owner in the Association and the right of the Association to suspend the right to use the Common Areas by an Owner for any period during which any assessment against his Lot remains unpaid, and for a period not to exceed sixty (60) days for any infraction of its published rules and regulations;
- (c) the right of the Declarant or the Association to grant utility, drainage and other easements across the Common Areas;
- (d) the Pier, Boatslips and Boatslip Path may be used only by those Owners specifically entitled thereto under this Declaration; access for the Boatslip Owners to and from the Pier and Boatslips adjacent to the Amenity Area shall be exclusively over and across the Boatslip Path;
 - (e) the provisions of Article IV, Section 8 below;
- (f) the provisions of <u>Article VIII</u> of this
- Section 3. Delegation of Use. Any Owner may delegate, in accordance with the Bylaws, his right of enjoyment to the Common Areas and facilities located thereon to the members of his family, his guests, or tenants occupying the Owner's lot pursuant to a lease agreement.

ARTICLE IV

THE ASSOCIATION

- Section 1. Membership. Every Owner of a Lot shall be a Member of the Association. Membership shall be appurtenant to and may not be separated from ownership of any Lot.
- Section 2. Classes of Lots and Voting Rights. The voting rights of the Membership shall be appurtenant to the ownership of Lots. There shall be two classes of Lots with respect to voting rights:
 - (a) Class A Lots. Class A Lots shall be all Lots except Class B Lots as defined below. Each Class A Lot shall entitle the Owner(s) of said Lot to one (1) vote. When more than one person owns an interest (other than a leasehold or security interest) in any Lot, all such persons shall be Members and the voting rights appurtenant

to said Lot shall be exercised as they, among themselves, determine, but in no event shall more than one (1) vote be cast with respect to any Class A Lot.

(b) Class B Lots. Class B Lots shall be all Lots owned by Declarant which have not been conveyed to purchasers who are not affiliated with the Declarant. The Declarant shall be entitled to four (4) votes for each Class B Lot owned by it.

Section 3. Relinquishment of Control. The Class B membership shall cease and be converted to Class A membership on the happening of either of the following events, whichever occurs earlier:

- (a) when the number of votes in the Class A membership held by Owners occupying full-time homes in the Subdivision equals the total number of votes outstanding in the Class B membership; or
- (b) upon the expiration of five (5) full years after the registration of this Declaration, unless Declarant, in its sole discretion, elects to convert the Class B Lots to Class A Lots at an earlier time.

Section 4. Availability of Documents. The Association shall maintain current copies of the Declaration, the Bylaws and other rules concerning the Development as well as its own books, records, and financial statements available for inspection by all Owners, Mortgagees and insurers and guarantors of Mortgages that are secured by Lots. All such documents shall be available upon reasonable notice and during normal business hours. In addition, any Mortgagee may, at its own expense, have an audited statement prepared with respect to the finances of the Association.

Section 5. Management Contracts. The Association is authorized and empowered to engage the services of any person, firm or corporation to act as managing agent of the Association at a compensation to be established by the Board of Directors and to perform all of the powers and duties of the Association. Provided, however, that the term of any such agreement with a managing agent shall not exceed one (1) year and shall only be renewed by agreement of the parties for successive one (1) year terms. Any such contract shall be terminable by the Association with or without cause upon ninety (90) days' prior written notice to the manager without payment of a termination fee.

Section 6. Maintenance. Maintenance of the Public Roads shall conform to the standard of maintenance (if one is ascertainable) which would be required by the Oconee Public

Works Department or other governmental entity before it would accept such Public Roads for maintenance. The Public Roads shall be maintained by the Association, provided that the Declarant, in its sole discretion, has the right to reimburse the Association for maintenance cost until the Public Roads are accepted for maintenance by the Oconee Public Works Department or other governmental entity.

The Common Areas, together with all utilities, easements and amenities located within the Common Areas and not otherwise maintained by public entities or utilities, shall be maintained by the Association.

- (a) Maintenance of the Entrance Monument shall include maintenance, repair and reconstruction, when necessary, of the stone monuments, signage, irrigation, planters and lighting located thereon and providing and paying for landscaping, utility charges for irrigation and lighting of the stone monuments and signage located thereon;
- (b) Maintenance of the Piers and Boatslips shall include the maintenance, repair and reconstruction, when necessary, of the Piers and Boatslips, including all structures, lighting, water lines and other fixtures, wire, railings and other facilities located thereon, providing and paying for utility charges therefore and maintaining the same in a clean and orderly condition;
- (c) Maintenance of the Cabana shall include all interior and exterior maintenance (including, where necessary, repair and reconstruction) of the Cabana building, sidewalks, walkways, landscaping and other facilities appurtenant to the Cabana, including the payment of all utility charges therefor;
- (d) Maintenance of the Pool shall include the maintenance, repair and reconstruction, where necessary, of the Pool, including all drainage, lighting, fencing, paving and other facilities appurtenant thereto, and including the payment of all utility charges therefor;
- (e) All Common Areas, including Piers and Boatslips, shall be clean, free from debris and maintained in an orderly condition, together with the landscaping thereon (if any) in accordance with the highest standards for private parks, including any removal and replacement of any landscaping, utilities, or improvements located therein;
- (f) Maintenance of the Parking Area shall include repair, maintenance and reconstruction, when necessary, of the pavement; and irrigation and landscaping, as necessary, including payment of the electrical costs of lighting and irrigation;

- (g) Maintenance of the Boatslip Path shall include repair, maintenance, and reconstruction, when necessary, of the path; and irrigation and landscaping, as necessary, including payment of the electrical costs of lighting and irrigation (if any); and
- (h) The Association shall not be responsible for the maintenance of any Lot or any portion of any Lot or the improvements within the boundaries thereof. The Owners of such Lots shall be responsible for same.
- Section 7. Reserve Fund. The Association shall establish and maintain an adequate reserve fund for the periodic maintenance, repair and replacement of improvements located on all Common Areas which the Association is obligated to maintain and in order to fund unanticipated expenses of the Association or to acquire equipment or services deemed necessary or desirable by the Board of Directors. Such reserve fund shall be collected and maintained out of the Annual and Boatslip Assessment, as hereinafter defined, as set forth in Article V, Section 2(f) and Article VI, Section 2(g).
- Section 8. Piers, Boatslips and Boatslip Path. Declarant shall have the exclusive right to construct some or all of the Piers and Boatslips, in the approximate locations shown on the Map and on Exhibit "C", as well as any additional Piers or Boatslips which may be added to the Development in the future pursuant to the provisions of this Declaration.
- (a) Upon the construction of one or more Piers and Boatslips as set forth above, Boatslips shall be designated for the exclusive use of the Owners of certain Lots and transferred among Owners as follows:
- In a recorded deed or other recorded instrument, (i) may designate one numbered Boatslip appurtenance to any individual Lot. The Lot to which Boatslip is designated as an appurtenance shall thereafter be a Boatslip Lot subject to the provisions ο£ subparagraph Such recorded deed or other recorded instrument 8(a)(ii). shall operate to grant the Boatslip Lot Owner the exclusive right and license to use the designated Boatslip. The creation of a Boatslip Lot shall be conclusively deemed to establish a valid sublease of the designated Boatslip from the Association to the Boatslip Lot Owner for as long as such Lot shall remain a Boatslip Lot. Once designated in such deed or other recorded instrument, the exclusive right to use the designated Boatslip shall not be separated from ownership of the Boatslip Lot to which it is appurtenant, but, rather, shall run with the title to such Boatslip Lot unless and until the right to use the designated Boatslip is conveyed by recorded deed or other instrument as set forth in subparagraph 8(a)(ii). Any deed, deed of trust, mortgage, transfer or other conveyance or

encumbrance of a Boatslip Lot shall also transfer, convey or encumber (as the case may be) the right to use the Boatslip appurtenant thereto, even if not expressly included therein.

- (ii) The exclusive right to use a particular Boatslip may be conveyed by recorded deed or other recorded instrument to another Owner. Upon such conveyance, the transferor's Lot shall cease to be a Boatslip Lot and the transferee's Lot shall thereafter be a Boatslip Lot, in which case the right to use the transferred Boatslip shall then run with the title to such Boatslip Lot as set forth in subparagraph 8(a)(i). A Boatslip may not be conveyed, assigned or leased to anyone or any entity other than an Owner.
- (b) Declarant shall have the right to use and shall have the obligation to pay Boatslip and Special Boatslip Assessments on any Boatslips constructed by them and not conveyed to an Owner or the Association.
- (c) In the event that a Pier contains more Boatslips than there are Boatslip Lots in the Subdivision, then any Boatslip which is not designated as an appurtenance to a Boatslip Lot shall remain the property of the Association. Such an undesignated Boatslip shall be owned by the Association for the common use and enjoyment only of the Owners of Boatslip Lots, their families, guests and invitees, for the purpose of temporarily docking boats, and may not be leased by the Association to, or used by, any other party or the public. No boat or other recreational vehicle shall be permitted to remain overnight in any undesignated Boatslip.

The use of the Piers and Boatslips is and shall be subject to each of the following:

- (i) rules and regulations for use promulgated by the Association:
- (ii) all laws, statutes, ordinances and regulations of all federal, state and local governmental bodies having jurisdiction thereon; and
- (iii) rules and regulations for use established by Duke Power Company, its successors and assigns.
- (d) The Board of Directors, pursuant to the Bylaws attached hereto as Exhibit "B", shall adopt rules and regulations governing the use of the Piers, Boatslips and Boatslip Path and the personal conduct thereon of the Members owning Boatslip Lots and their families, guests, invitees and tenants. Should Members owning Boatslip Lots desire to amend such rules and regulations, then a meeting of the Members owning Boatslip Lots may be called and held, in accordance with Article III of the Bylaws, for the purpose of voting to amend

such rules and regulations. If such a meeting is duly called and held, the Boatslip Lot Owners may direct the Board of Directors to make such amendments to the rules and regulations governing the use of the Piers, Boatslips and Boatslip Path, including additions to and deletions of portions of such rules and regulations, as are approved by a vote of the Members owning Boatslip Lots, in accordance with <u>Article III</u> of the Bylaws, and as are permitted under the Association's lease with Duke Power Company as to the lake bed over which the Piers and Boatslips are located.

(e) The Piers, Boatslips and Boatslip Path may only be used by Owners of Boatslip Lots, their families, guests, invitees or tenants occupying the Boatslip Lot pursuant to a lease agreement. Each Boatslip may only be used by the Owner(s) of the Boatslip Lot to which such Boatslip is appurtenant, their families, guests, invitees or tenants occupying the Boatslip Lot pursuant to a lease agreement.

ARTICLE V

COVENANT FOR ANNUAL AND SPECIAL ASSESSMENTS

Section 1. Creation of the Lien and Personal Obligation for Annual, Special and Special Individual Assessments. Declarant, for each Lot owned within the Property, hereby covenants, and each Owner of any Lot by acceptance of a deed therefor, whether or not it shall be so expressed in such deed, is deemed to covenant and agree to pay to the Association Annual Assessments, Special Assessments and Special Individual Assessments, as hereinafter defined, established and collected hereinafter provided. Any such assessment or together with interest, costs, and reasonable attorneys' fees, shall be a charge and a continuing lien upon the Lot against which each such assessment or charge is made. Each such assessment or charge, together with interest, costs reasonable attorneys' fees, shall also be the obligation of the Owner of such Lot at the time when the assessment fell due. The personal obligation for delinquent personal assessments or charges shall not pass to an Owner's successors in title unless expressly assumed by them.

Section 2. Purpose of Annual Assessments. The assessments to be levied annually by the Association against each Lot ("Annual Assessments") shall be used as follows:

(a) to repair, clean, maintain and reconstruct, when necessary, the Common Areas (excluding the Piers, Boatslips and Boatslip Path) as more particularly set forth in <u>Article IV</u>, <u>Section 6</u> of this Declaration;

- (b) to pay all ad valorem taxes levied against the Common Areas and any other property owned by the Association (other than the Piers and Boatslips, and property owned in connection therewith);
- (c) to pay the premiums on all insurance carried by the Association pursuant hereto or pursuant to the Bylaws, except for such insurance carried specifically in connection with the Piers and Boatslips;
- (d) to pay all legal, accounting and other professional fees incurred by the Association in carrying out its duties as set forth herein or in the Bylaws, except for such fees incurred specifically in connection with the Piers, Boatslips and Boatslip Path;
- (e) to maintain contingency reserves as to the amounts described in subsection (a) above for the purposes set forth in <u>Article IV</u>, <u>Section 7</u> hereof in amounts as determined by the Board of Directors; and
- (f) to maintain or caused to be maintained the Public Road to the standard of maintenance (if one is ascertainable) which would be required by the Oconee Public Works Department or other governmental entity before it would accept such Public Roadways for maintenance.

Section 3. Payment of Annual Assessments: Due Dates. The Annual Assessments provided for herein shall commence as to each Lot on January 1, 1994. The Annual Assessments for the calendar year beginning January 1, 1994 shall be Three Hundred Eighty and No/100 Dollars (\$380.00) per Lot, which amount shall be due and payable in advance no later than January 31, 1994. The Annual Assessments for each and every year beginning each January 1 thereafter shall be in an amount as set by the Board of Directors, in accordance with <u>Section 4</u> of this <u>Article V</u>, and shall be due and payable in two (2) semi-annual installments of one-half (%) each, such installments being due and payable no later than January 31 and July 31, respectively, of each such calendar year. The Board of Directors shall fix the amount of the Annual Assessment as to each Lot for any calendar year at least thirty (30) days prior to January 1 of such calendar year, and the Association shall send written notice of the amount of the Annual Assessment, as well as the amount of the first installment due, to each Owner on or before January 1 of such year. In addition, the Association shall written notice that the second Annual Assessment installment is due and the amount of such installment to each Owner on or before July 1 of each calendar year. Failure of the Association to send the notice described in this Section 3 shall not relieve the Owners of their liability for Annual Assessments.

Section 4. Maximum Annual Assessment.

- (a) For calendar years beginning January 1, 1995 and thereafter, the Board of Directors, by a vote in accordance with the Bylaws, without a vote of the Members, may increase the Annual Assessments each year by a maximum amount equal to the previous year's Annual Assessments times the greater of (1) ten percent (10%), or (2) the annual percentage increase in the Consumer Price Index, All Urban Consumers, United States, All Items (1982-84 = 100) (hereinafter "CPI") issued by the U.S. Bureau of Labor Statistics for the most recent 12-month period for which the CPI is available. If the CPI is discontinued, then there shall be used the index most similar to the CPI which is published by the United States Government indicating changes in the cost of living. If the Annual Assessments are not increased by the maximum amount permitted under the terms of this provision, the difference between any actual increase which is made and the maximum increase permitted for that year shall be computed and the Annual Assessments may be increased by that amount in a future year, in addition to the maximum increase permitted under the terms of the preceding sentence for such future year, by a vote of the Board of Directors, without a vote of the Members.
- (b) From and after July 1 of the year immediately following the conveyance of the first Lot to an Owner, the maximum annual assessment may be increased above the maximum amount set forth in (a) above by a vote of two-thirds (2/3) of each class of Members who are voting in person or by proxy, at a meeting duly called for this purpose.
- Assessments at an amount not in excess of the maximum set forth in Subparagraph (a) above (the "Maximum Annual Assessment"). If the Board of Directors shall levy less than the Maximum Annual Assessment for any calendar year and thereafter, during such calendar year, determine that the important and essential functions of the Association cannot be funded by such lesser assessment, the Board may, by vote in accordance with the Bylaws, levy a supplemental Annual Assessment ("Supplemental Annual Assessment"). In no event shall the sum of the Annual and Supplemental Annual Assessments for any year exceed the applicable Maximum Annual Assessment for such year.
- Section 5. Special Assessments for Capital Improvements. In addition to the Annual Assessments authorized above, the Association may levy, in any assessment year, a special assessment ("Special Assessment") applicable to that year only for the purpose of defraying, in whole or in part, the cost of any construction, reconstruction, repair or replacement of the Cabana, Pool, Parking Area or Entrance Monuments, including fixtures and personal property related thereto. Provided that any such assessment must be approved by a vote of no less than

two-thirds (2/3) of the votes of each class of Members who are voting in person or by proxy at a meeting duly called for this purpose.

Section 6. Special Individual Assessments. In addition to Annual Assessments and Special Assessments above, the Board of Directors shall have the power to levy a special assessment applicable to any particular Lot Owner ("Special Individual Assessment") (i) for the purpose of paying for the cost of any construction, reconstruction, repair or replacement of any damaged component of the Common Areas, including the Public Roads, occasioned by any act or omission of such Lot Owner(s), members of such Lot Owner's family, or such Lot Owner's agent, guests, employees or invitees and not the result of ordinary wear and tear or (ii) for payment of penalties or other charges imposed against any particular Lot Owner relative to such Lot Owner's failure to comply with the terms and provisions of this Declaration, the Bylaws or any rules or regulations promulgated Association or the Declarant pursuant to this Declaration or the Bylaws. Provided, however, that Declarant shall not be obligated to pay any Special Individual Assessment except with Declarant's prior written approval. The due date of any Special Individual Assessment levied pursuant to this <u>Section 6</u> shall be fixed in the Board of Directors resolution authorizing such Special Individual Assessment. Upon the establishment of a Special Individual Assessment, the Board shall send written notice of the amount and due date of such Special Individual Assessment to the affected Owner(s) at least thirty (30) days prior to the date such Special Individual Assessment is due.

Section 7. Assessment Rate.

- (a) With the exception set forth in subsection (b) below, both Annual and Special Assessments must be fixed at a uniform rate for all Lots;
- (b) Annual and Special Assessments for each Lot owned by Declarant and unoccupied as a residence shall be one-third (1/3) of the Annual and Special Assessments for each other Lot in the Subdivision not owned by Declarant.

ARTICLE VI

COVENANT FOR BOATSLIP AND SPECIAL BOATSLIP ASSESSMENTS

Section 1. Creation of the Lien and Personal Obligation for Boatslip and Special Boatslip Assessments. Declarant, for each Boatslip Lot owned within the Property, hereby covenants, and each Owner of any Boatslip Lot by acceptance of a deed therefor, whether or not it shall be so expressed in such deed, or by acceptance of any other recorded instrument which designates a Boatslip as an appurtenance to such Owner's Lot as

more particularly set forth in Article IV, Section 8 of this Declaration is deemed to covenant and agree to pay to the Association, in addition to the Annual and Special Assessments provided for herein, Boatslip Assessments and Special Boatslip Assessments, as hereinafter defined, for maintenance and repair costs of the Pier and Boatslips, established and collected as hereinafter provided. Any such assessment or charge, together with interest, costs, and reasonable attorneys' fees, shall be a charge and a continuing lien upon the Boatslip Lot against which each such assessment or charge is made and upon the right to use the Pier and the Boatslip appurtenant to such Boatslip Lot. Each such assessment or charge, together with interest, and reasonable attorneys' fees, shall also be the personal obligation of the Owner of such Boatslip Lot effective at the time when the assessment fell due. The personal obligation for delinquent assessments or charges shall not pass to an Owner's successors in title unless expressly assumed by them.

Section 2. Purpose of Boatslip Assessments. The assessments to be levied annually by the Association against each existing, in place Boatslip Lot ("Boatslip Assessments") shall be used as follows:

- clean, maintain, repair and reconstruct, (a) to necessary, the Piers, Boatslips and Boatslip Path, lighting and other fixtures, wires, including all railings and other facilities located thereon, including the maintenance, repair, and replacement, when necessary, of any landscaping around such Piers or Boatslips, as more particularly set forth in Article IV, Section 6 of this Declaration;
- (b) to provide and pay for lighting of and water service to the Piers, Boatslips and Boatslip Path, to the extent necessary for the safety and enjoyment of the users thereof;
- (c) to pay all ad valorem taxes levied against the Piers and Boatslips and any other property owned by the Association in connection therewith;
- (d) to pay all lease payments, if applicable, to Duke Power Company for the lease of the land on which the Piers and Boatslips are located;
- (e) to pay the premiums on all insurance carried by the Association in connection with the Piers and Boatslips pursuant hereto or pursuant to the Bylaws;
- (f) to pay all legal, accounting and other professional fees incurred by the Association in carrying out its

- duties as set forth herein or in the Bylaws in connection with the Piers and Boatslips; and
- (g) to maintain contingency reserves as to the amounts described in subsection (a) and (b) above for the purposes set forth in <u>Article IV</u>, <u>Section 7</u> hereof in amounts as determined by the Board of Directors.

Section 3. Payment of Boatslip Assessments: Due Dates. The Boatslip Assessments provided for herein shall commence and be due and payable annually in advance as to each Boatslip Lot on January 1, 1994. Boatslip Assessments for Boatslips not constructed by January 1, 1994 shall be due and payable thirty (30) days following the assignment of a completed Boatslip to a Boatslip Lot as set forth in <u>Article IV</u>, <u>Section 8</u> of this Declaration (such assessment shall be prorated from the date of such assignment through the remainder of the calendar year for which such assessment is due). The Boatslip Assessments for the year beginning January 1, 1994 shall be Two Hundred Fifty and No/100 Dollars (\$250.00) per Boatslip Lot, which amount shall be due and payable in advance no later than January 31, 1994. The Boatslip Assessments for each and every year thereafter shall be in an amount as set by the Board of Directors, in accordance with <u>Section 4</u> of this <u>Article VI</u>, and shall be due and payable no later than January 31 of each such year. The Board of Directors shall fix the amount of the Boatslip Assessment as to each Boatslip Lot for any year at least thirty (30) days prior to January 1 of such year, and the Association shall send written notice of the amount of the Boatslip Assessment to each Boatslip Lot Owner on or before January 1 of such year. Failure of the Association to send the notice described in this <u>Section 3</u> shall not relieve the Owners of their liability for Boatslip Assessments. The Board of Directors shall have the right, but not the obligation, to collect the Boatslip Assessments on a semi-annual basis if it elects to do so at some future date.

Section 4. Maximum Boatslip Assessment.

(a) For calendar years beginning January 1, 1995 and thereafter, the Board of Directors, by a vote in accordance with the Bylaws, without a vote of the Members, may increase the Boatslip Assessments each year by a maximum amount equal to the previous year's Boatslip Assessments times the greater of (1) ten percent (10%), or (2) the annual percentage increase in the Consumer Price Index, All Urban Consumers, United States, All Items (1982-84=100) (hereinafter "CPI") issued by the U.S. Bureau of Labor Statistics for the most recent 12-month period for which the CPI is available. If the CPI is discontinued, then there shall be used the index most similar to the CPI which is published by the United States Government indicating changes in the cost of living. If the Boatslip Assessments are not increased by the maximum amount permitted under the terms

- of this provision, the difference between any actual increase which is made and the maximum increase permitted for that year shall be computed and the Boatslip Assessments may be increased by that amount in a future year, in addition to the maximum increase permitted under the terms of the preceding sentence for such future year, by a vote of the Board of Directors, without a vote of the Members.
- (b) From and after January 1, 1995, the Boatslip Assessments may be increased without limitation if such increase is approved by a vote of no less than two-thirds (2/3) of each class of Members owning Boatslip Lots, at a meeting duly called for this purpose.
- The Board of Directors may fix the Boatslip (c) Assessments at an amount not in excess of the maximum set forth in subparagraph (a) of this Section 4 (the "Maximum Boatslip Assessment"). If the Board of Directors shall levy less than the Maximum Boatslip Assessment for any calendar year thereafter, during such year, determine that the important and essential functions of the Association as to the Piers and Boatslips cannot be funded by such lesser assessment, the Board vote in accordance with the Bylaws, supplemental Boatslip Assessment ("Supplemental Boatslip Assessment"). In no event shall the sum of the Boatslip and Supplemental Boatslip Assessments for any year exceed the applicable Maximum Boatslip Assessment for such year.
- Section 5. Special Assessments for Boatslip Improvements. In addition to the Boatslip Assessments authorized above, the Association may levy, in any assessment year, a special Boatslip Assessment ("Special Boatslip Assessment") applicable to that year only for the purpose of defraying, in whole or in part, the cost of any reconstruction, repair or replacement of the Pier and Boatslips, and any capital improvement located thereon, including lighting, water lines and other fixtures, poles, wires, railings and other facilities located thereon and personal property related thereto. Provided that any such assessment must be approved by a vote of no less than two-thirds (2/3) of each of class of Members owning Boatslip Lots, taken at a duly held meeting of such Members in accordance with the Bylaws, and further providing that any such Special Boatslip Assessment may be levied only against the Owners of Boatslip Lots.

Section 6. Assessment Rate.

- (a) With the exception set forth in subsection (b) below, both Boatslip and Special Boatslip Assessments must be fixed at a uniform rate for all Boatslip Lots;
- (b) Boatslip and Special Boatslip Assessments for each Boatslip Lot owned by Declarant and unoccupied as a

residence shall be one-third (1/3) of the Boatslip and Special Boatslip Assessments for each other Boatslip Lot in the Subdivision not owned by Declarant.

ARTICLE VII

GENERAL ASSESSMENT PROVISIONS

Section 1. Certificate Regarding Assessments. The Association shall, upon demand, and for a reasonable charge, furnish a certificate signed by an officer of the Association setting forth whether the assessments on a specified Lot have been paid. A properly executed certificate of the Association as to the status of assessments on a Lot is binding upon the Association as of the date of its issuance.

Effect of Nonpayment of Assessments: Remedies Section 2. of the Association. Any Annual or Boatslip Assessment installment not paid by its due date as set forth in Article V, Section 3 or Article VI, Section 3 hereof, or any other assessment not paid by its due date, shall bear interest from such due date at the rate of eighteen percent (18%) per annum or the highest rate then permitted by law, whichever is less. In addition to such interest charge, the delinquent Owner shall such late charge as may have been theretofore pay established by the Board of Directors to defray the costs arising because of late payment. The Association may bring an action at law against the delinquent Owner or foreclose the lien against the Lot and the right to use a Boatslip, if applicable, and interest, late payment charges, costs attorney's reasonable fees related to such action foreclosure shall be added to the amount of such assessment. Owner may waive or otherwise escape liability for the assessments provided for herein by not using the Common Areas and/or his Boatslip, if applicable, or by abandoning his Lot.

Subordination of the Lien to Mortgages. lien of the assessments provided for in Articles V and VI of this Declaration shall be subordinate to the lien of any first Mortgage on a Lot or any mortgage or deed of trust to the Declarant. Sale or transfer of any Lot shall not affect the assessment lien. The sale or transfer of any Lot pursuant to mortgage foreclosure, or any proceeding in lieu thereof, however, shall extinguish the lien of such assessments as to payments which became due prior to such sale or transfer; provided, however, that the Board of Directors may in its sole discretion determine such unpaid assessments to be an Annual, Special, Boatslip or Special Boatslip Assessment, applicable, collectable pro rata from all Owners (or from all Boatslip Lot Owners if a Boatslip or Special Bo Assessment), including the foreclosure sale purchaser. Boatslip pro rata portions are payable by all Owners (or all Boatslip Lot Owners if a Boatslip or Special Boatslip Assessment) notwithstanding the fact that such pro rata portions may cause the Annual Assessment or Boatslip Assessment to be in excess of the Maximum Annual Assessment, Maximum Boatslip Assessment permitted hereunder. No sale or transfer shall relieve the purchaser of such Lot from liability for any assessments thereafter becoming due or from the lien thereof, but the lien provided for herein shall continue to be subordinate to the lien of any mortgage or deed of trust as above provided.

ARTICLE VIII

RESTRICTIONS

Section 1. Land Use, Building Type and Residential Restrictions. All Lots in the Subdivision shall be known and described as residential lots and shall be used only for private residential and recreational purposes. No structure shall be erected, altered, placed or permitted to remain on any Lot other than for use as a single family residential dwelling, unless otherwise provided herein, and only one single-family residential dwelling not exceeding 2½ stories in height above ground shall be erected or permitted to remain upon any Lot. No mobile home, modular home or shell home may be erected or permitted to remain on any Lot. A private garage, outbuildings, fixed piers and floating boat dock facilities incidental to the residential use of the Lot are expressly permitted upon the condition that they are not rented, leased nor otherwise used for remuneration, subject to the other covenants and restrictions contained herein. No detached garage or outbuildings shall at any time be used as a residence. Furthermore, no boat (including a houseboat), whether existing on a Lot or docked at a fixed pier or floating boat dock which is appurtenant to any Property in the Subdivision, may at any time be used as a residence.

Section 2. Dwelling Size. The square footage requirements hereinafter set forth are enclosed heated floor area and are exclusive of the area in unfinished basements, unheated porches of any type, attached or detached garages, carports, and unheated storage areas, decks or patios.

- (a) For Waterfront Lots: Any one story dwelling erected upon any Waterfront Lot shall contain not less than 1600 square feet; any 1½ story or bi-level or tri-level dwelling shall contain not less than 1800 square feet with at least 1000 square feet on the first floor in 1½ story dwellings, 1000 square feet on the main floor of bi-level dwellings, and 1000 square feet in the upper two floors of tri-level dwellings; any 2 or 2½ story dwelling shall contain not less than 1800 square feet and the first floor shall contain not less than 1000 square feet.
- (b) For Non-Waterfront Lots: Any one story dwelling erected upon any Non-Waterfront Lot shall contain not less

than 1400 square feet; any 1½ story or bi-level or tri-level dwelling shall contain not less than 1600 square feet with at least 1000 square feet on the first floor in 1½ story dwellings, 1000 square feet on the main floor of bi-level dwellings, and 1000 square feet in the upper two floors of tri-level dwellings; any 2 or 2½ story dwelling shall contain not less than 1600 square feet and the first floor shall contain not less than 1000 square feet.

Section 3. Building Construction and Quality. All buildings and outbuildings erected upon any Lot shall be constructed of new material of good grade, quality and appearance and shall be constructed in a proper, workmanlike manner. No building shall be erected unless it is completely underpinned with a solid brick, concrete block, or poured concrete foundation. If a concrete block or poured concrete foundation is used, the exposed portion must be covered with brick, stone or stucco-like material. The exterior surface of any building shall not be of asbestos shingle siding, imitation brick or stoneroll siding. or exposed concrete or cement blocks. The exterior surface of any garage, outbuilding or appurtenant structure or building erected on or located on any Lot shall be aesthetically compatible with, and of material and construction comparable in cost and design to, the exterior surface of the dwelling/residence located on said Lot. All buildings shall have roofs (except for dormers) of not less than 6 in 12 pitch and not less than 12 inch overhang, covered with slate, cedar shakes, tile or fiberglass shingles. Tin or rolled roofing material is not permitted. The exterior of all dwellings/houses and other structures must be completed within one (1) year after the commencement of construction, except where such completion is impossible due to strikes, fires, national emergency or natural calamities.

<u>Section 4</u>. <u>Temporary Structures: Structure Materials</u>. No residence, building, or structure of a temporary nature shall be erected or allowed to remain on any Lot.

Section 5. Building Setback Lines. No building on any Lot (including any stoops, porches, or decks) shall be erected or permitted to remain within the front (street right-of-way) or side abutting right-of-way (for a corner Lot) building setback lines as noted on the Map (see Article I, Section 16). Notwithstanding any rear setback restriction noted on the Map, no building, including stoops, porches, decks, shall be erected or permitted to remain nearer than fifty (50) feet to the rear (waterside) lot line of any Lot adjoining the Waters of Lake Keowee. Piers and dock facilities are exempt from the rear setback restrictions provided they comply with the provisions set forth in **Section 22** of this **Article VIII.** In the event any zoning or subdivision ordinance, floodway regulations, or other ordinance, law or regulation applicable to a Lot shall prescribe greater setbacks, then all buildings erected during the pendency of that zoning or subdivision ordinance, floodway regulations or other ordinance, law or regulation shall conform to said requirements.

Section 6. Minor Setback Violations. In the event of the unintentional violation of any of the building setback covenants set forth above, in the amount of ten percent (10%) or less of the setback covenant in question, Declarant reserves the right, but is not obligated, to waive in writing such violation of the setback covenants upon agreement of the Owner of the Lot upon which the violation occurs, provided that such change is not in violation of any zoning or subdivision ordinance or other applicable law or regulation.

Section 7. Combination or Subdivision of Lots. Except as otherwise set forth herein, no Lot shall be subdivided by sale or otherwise so as to reduce the Lot area shown on the Map. However, an Owner of a Lot may combine with a portion of or all of another contiguous Lot so long as the parcel or parcels which result from such combination do not violate any applicable zoning ordinance or other applicable law or regulation. In the event that two Lots are completely combined so as to create one parcel, the resulting parcel shall be considered as one Lot for the purposes of this Article VIII, but shall continue to be considered as two Lots for all other purposes (including voting and assessments). Furthermore, the Owner of any Lot which combines with all or a portion of a contiguous Lot shall be solely responsible for any costs which may result from such combination, including the costs of relocating any existing easements. Not withstanding the foregoing, Declarant reserves by Declarant as may be needed to meet septic system requirements or for any other reason.

Section 8. Utility Easements. Declarant hereby reserves easements for the installation and maintenance of utilities (electricity, septic system, sewer, water, gas, telephone, cable t.v., etc.) and drainage facilities are reserved over the front and rear ten (10) feet of each Lot and over the areas five (5) feet in width along each side lot line of each Lot. Additional drainage easements and utility easements are reserved as more particularly shown and delineated on the Map and in other recorded easement documents. Within such easements, no structure, planting or other materials shall be placed or permitted to remain which may damage or interfere with the installation and maintenance of utilities or which may interfere with drainage and the flow of water within the easement areas. The Owner of each Lot shall maintain that portion of the Lot lying within the easement areas as defined herein and shall maintain any improvements located thereon except those improvements installed and maintained by a public authority or utility company. Declarant reserves the right to create and impose additional easements over any unsold Lot or Lots for street drainage, utility and entry signage installation purposes by the recording of appropriate

instruments, and such shall not be construed to invalidate any of these covenants.

Section 9. Stormwater Drainage Easement. Declarant reserves over the Amenities Area an easement for drainage of stormwater runoff from Lots and Public Roads within the Subdivision.

Section 10. Entrance Monument Easement. Declarant hereby reserves a non-exclusive perpetual easement for the purposes of landscaping and maintaining the entryway and erecting Entrance Monument maintaining the for the Subdivision. An easement reserved is hereby by Declarant its successors in interest and assigns, the and granted over the parcel located on Emerald Pointe Drive Association, labeled "COS" on the Map.

Declarant or the Association shall erect and maintain a stone monument with an entrance sign upon the Entrance Monument Easement. Entrance Signs shall be built to the applicable governmental standards for signs.

Section 11. Fences and Walls. No wooden fence, or brick or stone wall may be erected nearer the front lot line of a Lot than the front face of the dwelling located on such Lot. In the case of a corner Lot, no side yard fence shall be located nearer than the side of the house facing the side street line. Exempt from these restrictions is split-rail fencing. Otherwise, no wooden fences, or brick or stone walls greater than six (6) feet in height are permitted except the Board of Directors may issue a variance regarding height and/or openness in the case of a boundary line on the exterior perimeter of Emerald Pointe. Chain link or other metal fencing is not permitted, except that: (i) 2" x 4" metal mesh may be used with split rail fencing to contain animals or children within rear or side yards; and (ii) chain link or other metal fencing may be used upon the Amenity Area. No fencing shall have more than seventy percent (70%) of any of its surface closed as viewed from a point on a line of sight perpendicular to the line of the fence, except Board issued variances for exterior perimeter fencing.

Section 12. Signs. No signs of any kind may be displayed to the public view on any Common Area other than upon the Entrance Monument Easement as set forth in Section 10 above or as approved by the Board of Directors. No signs of any kind may be displayed to the public view on any Lot with the following exceptions which may not exceed 5 square feet in size or extend more than 3 feet above the ground:(a) one sign (on the Lot only) advertising the property for sale; and in the case of waterfront lots, one additional such sign may be placed near the waterfront; and (b) a builder/contractor and subcontractors may place advertising signs on the lot during the construction and sales period or maintenance; and (c) temporary political signs, which may be displayed for no more than 30 days prior to an election and must be removed within 5 days after an election; and (d) security/alarm signs. These restrictions shall never apply to permanent Entrance Monuments.

Section 13. Antennas; Satellite Dishes or Discs. No freestanding radio or television transmission or reception towers, antennas, discs or satellite dishes may be erected or maintained closer than seventy-five (75) feet to the boundary line of Lake Keowee, or within the front or sideyard setback line of any Lot, or within any area of the Lot which is visible from the Public Roads. All satellite dishes and discs greated than two (2) feet in diameter must be of the black mesh variety. Notwithstanding the foregoing, customary pole and boom roof-mounted antennas which may extend not more than ten (10) feet above the highest roof line ridge of the house are permitted.

Section 14. Lot Maintenance; Trash Disposal. Each Owner shall keep his Lot in a clean and orderly condition and shall keep the improvements thereon in a suitable state of painting and repair, promptly repairing any damage thereto by fire or other casualty. No clothesline may be erected or maintained on any Lot. No Lot shall be used in whole or in part for storage of trash of any character whatsoever and no trash, rubbish, stored materials or similar unsightly items shall be allowed to remain on any Lot outside of an enclosed structure, except when temporarily placed in closed, sanitary containers pending collection by trash collection authorities or companies.

Section 15. Offstreet Parking; Off-Water Boat Storage. Each Lot owner shall provide a concrete or asphalt driveway which provides space for parking two automobiles off the street prior to the occupancy of any dwelling constructed on the Lot. No commercial vehicle shall be permitted to be parked within the public view, or view from adjoining Lot, other than service vehicles contracted by Lot owners to perform specific services. No vehicle under repair shall be parked upon or permitted to remain on any Lot or the Parking Area or any common property. No boat or boat on trailer may be parked, left, or stored within the public view. However, boats or boats on trailers may be temporarily stored on the owner's lot for maintenance or cleaning. Permission is required from the Board of Directors if the boat or boat on trailer shall remain over a 48-hour period. Small watercraft which are not combustion engine driven may be stored or secured on beach areas, provided they are maintained in good condition.

No trailer, mobile home, recreational vehicle, camper or boat shall be used as a residence.

All campers, motor homes and recreational vehicles must have a current license plate affixed and must be parked in an enclosed garage. All automobiles and non-commercial trucks must have a current license plate affixed and must be parked in a carport, enclosed garage, or on a concrete or asphalt driveway or in the Parking Area (when using the Amenity Area). Trailers of any type shall be kept substantially hidden from public view and not within the fifty foot (50') waterfront setback.

Section 16. Sewage Disposal. Every dwelling unit erected on any Lot shall be served by an approved septic system for the disposal of sewage, or connected to a private or public sewage disposal All septic systems or other private sewage system. shall be disposal systems approved by, and constructed and maintained in accordance with all the regulations requirements of all governmental authorities and regulatory agencies having jurisdiction.

Section 17. Nuisances. No noxious or offensive trade or activity shall be carried on upon any Lot or in any residential dwelling or outbuilding, nor shall anything be done thereon which may be or become an annoyance or nuisance to the neighborhood. No substance, thing or material shall be kept upon any Lot that will emit foul or obnoxious odors, or that will cause any noise that will or might disturb the peace and quiet of the occupants of surrounding property. No animals, livestock (including swine of any kind), or poultry of any kind shall be raised, bred, or kept on any Lot or in any residential dwelling or outbuilding except

that dogs, cats, or other household pets may be kept or maintained provided they do not become a nuisance, and are not kept, bred, or maintained for commercial purposes. The number of household pets kept or maintained shall not exceed three (3) in number except for newborn offspring of such household pets which are under nine (9) months in age, and turtles and fish, and constantly caged birds and small animals maintained inside the residence, unless such pets constitute an annoyance or hazard to the neighborhood.

Section 18. Diligent Construction. A11 construction, landscaping or other work which has been commenced on any Lot must be continued with reasonable diligence to completion and no partially completed houses or other improvements shall be permitted to exist on any Lot, except during such reasonable time period as is necessary for completion. The exterior of any building must be completed within one (1) year from the date of commencement of construction. Any damage to street, curb or sidewalk or any part of any Common Area or any utility system caused by an Owner shall be repaired by such responsible Owner. The Owner of each Lot shall at all times keep contiguous public and private areas free from any dirt, mud, garbage, trash or other debris which is occasioned by construction of improvements on such Owner's Lot. may provide for the cleaning of public and private areas due to activities of the Owner and may assess the Owner reasonable charge not to exceed the actual cost cleaning. Each Owner shall, consistent with construction practices, keep all portions of the Lot free of unsightly construction debris and shall at all times during construction either provide dumpsters for the containment of trash or other debris which is occasioned construction of improvements on a Lot, or take other measures consistent with standard construction practices necessary to keep the Lot free of such garbage, trash, or other debris. Each Owner shall be responsible for erosion control protection during any earth-disturbing operation. Owners shall implement erosion control practices as set forth on Exhibit "D" attached hereto and incorporated by reference herein.

Section 19. Public Water System. Declarant shall construct a water system in order to provide water supplies necessary to serve the Subdivision (the "Water System"). All water mains and pipes and other equipment necessary for the operation and maintenance of the Water System shall be located within the Utility Easements described in Section 8 of this Article VIII, or within public road rights-of-way. Upon its completion, the Water System and all mains, pipes, equipment and other personal property which is part thereof, shall become the property of Seneca Light and Water Department, a public utility company duly licensed and operating under the authority granted by the South Carolina Department of Health and Environmental Control. The Water System shall be the sole source of potable water for

the Subdivision, and no well may be dug or constructed on any Lot for the purpose of providing domestic water supply.

Section 20. Removal of Trees and Other Vegetation. All trees, shrubs and ground cover within the 50' waterfront setback shown on the Map are considered to be "protected" vegetation in that cutting and clearing generally is not permitted therein without the prior written consent of Declarant or the Board of Directors. The practical exceptions to this rule are that dead or diseased trees may be removed, poisonous plants may be removed, underbrush may be selectively cleared, understory may be thinned to provide better views, individual trees may be limbed up, and grass or ground covers may be planted.

"Mature trees" inside the 50 foot waterfront setback as shown on the Map may not be cut down or otherwise removed without the specific written approval of the Declarant or the Association. "Mature trees" for purposes of this Declaration shall mean the following:

Tree Type

Caliper

Evergreen .

6" or greater

Deciduous

6" or greater

Furthermore, in the event that trees, shrubs or ground cover is removed in connection with the improvements of any Lot, at least fifty percent (50%) of the area cleared of such vegetation (excluding built upon area) shall be replaced with grass (which grass shall be maintained upon such area) unless Declarant or the Board of Directors approves an alternative landscaping plan in writing.

The Association shall have the authority but not the obligation, in their sole discretion, to assess penalties against an Owner who cuts, damages, or removes any trees, shrubs or other vegetation on its Lot or any other Lot or Common Area contrary to the above provisions.

The penalties set out in this <u>Section 20</u> shall be considered Special Individual Assessments against the respective Owner's Lot, entitling the Association to the assessment collection remedies specified in <u>Article VII</u> of this Declaration.

Section 21. Marine Toilets. No water craft equipped with a marine toilet having a fixed or portable holding tank, or a through hull or overboard discharge toilet, shall be permitted at the Pier or Boatslips.

Section 22. Docks and Piers. The owner of any Lot adjoining the waters of Lake Keowee may construct one (1) dock, pier, or combined pier and dock, as determined by Duke Power Company and/or any governmental entity having jurisdiction at the time such improvements are to be constructed. Any waterfront improvement should have a low profile and open design to minimize obstruction of neighbors' views. Enclosed or two-level docks will not be allowed. Piers and docks shall be subject to approval by Duke Power Company and/or any governmental entity having jurisdiction at the time such improvements are made.

ARTICLE IX

INSURANCE

- Section 1. Board of Directors. The Board of Directors shall obtain and maintain at all times insurance of the type and kind and in no less than the amounts set forth below:
- (a) Fire. All improvements and all fixtures included Common Area, including the Cabana, Pool, Pier and Boatslips, and all personal property and supplies belonging to the Association shall be insured in an amount equal to 100% of the current replacement cost up to the amount specified in the insurance policy (exclusive of land, foundation, excavation and other normally excluded items) as determined annually by the Board of Directors with the assistance of the insurance company providing coverage. The Board of Directors shall, at least review the insurance coverage required herein and annually, determine 100% of the current replacement cost of improvements and fixtures and personal property and supplies. Such coverage shall provide protection against loss or damage by fire, windstorm, vandalism and malicious damage and all perils covered by a standard "all risk" insurance policy. such policies shall provide that adjustment of loss shall be approved by the Board of Directors and the insurance company. In addition to the provisions and endorsements set forth in Section 4 of this Article, the fire and casualty insurance described herein shall contain the following provisions:
 - (i) a waiver of subrogation by the insurer as to any claims against the Association, any officer, director, agent or employee of the Association, the Owners and their employees, agents, tenants and invitees; and
 - (ii) a provision that the coverage will not be prejudiced by act or neglect of one or more Owners when

said act or neglect is not within the control of the Association or by any failure of the Association to comply with any warranty or condition regarding any portion of the Property over which the Association has no control.

The property and public liability insurance policy shall not contain (and the insurance shall not be placed with companies whose charters or bylaws contain) provisions whereby: (1) contributions or assessments may be made against the Association, the Owners or the Mortgagees; (2) loss payments are contingent upon action by the carriers, directors, policy holders or members; and (3) there are limiting clauses (other than insurance conditions) which could prevent Owners or Mortgagees from collecting the proceeds.

- Public Liability. The Board of Directors shall also be required to obtain and maintain to the extent obtainable, public liability insurance in such limits as the Board of Directors may, from time to time, determine to be customary for projects similar in construction, location and use to the Development, covering each member of the Board of Directors, the managing agent, if any, and each Owner with respect to his liability arising out of the ownership, maintenance, or repair of the Common Areas; provided, however, that in no event shall the amounts of such public liability insurance ever be less than \$1,000,000 per occurrence against bodily injury, liability for including death resulting therefrom, and damage to property, including loss of use thereof, occurring upon, in or about, or arising from or relating to, the property or any portion thereof. Such insurance shall include endorsements covering cross liability claims of one insured against another, including the liability of the Owners as a group to a single Owner. The Board of Directors shall review such limits annually. Until the first meeting of the Board of Directors following the initial meeting of the Owners, such public liability insurance shall be in amounts of not less than \$1,000,000 per occurrence for claims for bodily injury and property damage.
- (c) <u>Fidelity Coverage</u>. The Board of Directors shall also be required to obtain fidelity coverage against dishonest acts on the part of all persons, whether officers, directors, trustees, employees, agents or independent contractors, responsible for handling funds belonging to or administered by the Association, in an amount determined by the Board of Directors in its discretion. An appropriate endorsement to the policy to cover any persons who serve without compensation shall be added if the policy would not otherwise cover volunteers.
- (d) Other. Such other insurance coverages, including flood insurance and worker's compensation, as the Board of Directors shall determine from time to time desirable.

- Section 2. Premium Expense. Premiums upon insurance policies purchased by the Board of Directors shall be paid by the Board of Directors and charged as a common expense to be collected from the Owners pursuant to Articles V and VI hereof.
- <u>Section 3.</u> <u>Special Endorsements</u>. The Board of Directors shall make diligent effort to secure insurance policies that will provide for the following:
- (a) recognition of any insurance trust agreement entered into by the Association;
- (b) coverage that may not be cancelled or substantially modified (including cancellation for nonpayment of premium) without at least forty-five (45) days' prior written notice to the named insured, any Insurance Trustee and all Mortgagees; and
- (c) coverage that cannot be cancelled, invalidated or suspended on account of the conduct of any officer or employee of the Board of Directors without prior demand in writing that the Board of Directors cure the defect and the allowance of a reasonable time thereafter within which the defect may be cured by the Association, any Owner or any Mortgagee.
- Section 4. General Guidelines. All insurance policies purchased by the Board of Directors shall be with a company or companies licensed to do business in the State of South Carolina and holding a rating of "A-10" or better by the issue of Best's Insurance Reports. All insurance policies shall be written for the benefit of the Association and shall be issued in the name of and provide that all proceeds thereof shall be payable to the Association. Notwithstanding any ο£ the foregoing provisions requirements relating to insurance, there may be named as an insured, on behalf of the Association, the Association's authorized representative, who shall have exclusive authority to negotiate losses under any policy providing such insurance.
- Section 5. Owner's Personal Property. The Association or the Declarant shall not be liable in any manner for the safekeeping or conditions of any boat or other personal property belonging to or used by any Owner or his family, guests or invitees, located on or used at the Pier, Boatslips, Amenity Area or other Common Areas. Further, the Association or the Declarant shall not be responsible or liable for any damage or loss to or of said boat, its tackle, gear, equipment or other property located thereon, or any other personal property of any Owner, his family, guests or invitees located on or used at the Pier, Boatslips or other Common Areas. Each Owner shall be solely responsible for all such boats and other personal property and for any damage thereto or loss thereof, and shall be responsible for the purchase of, at such Owner's

sole cost and expense, any liability or other insurance for damage to or loss of such property. Every Member of the Association is required to submit to the Association a Certificate of Insurance showing proof of boat liability insurance coverage at the time of initiating the use of the Piers and Boatslips.

ARTICLE X

RIGHTS OF MORTGAGEES

- Section 1. Approval of Mortgagees. Unless at least seventy-five percent (75%) of the Mortgagees holding Mortgages on Lots located within the Development then subject to the full application of this Declaration, have given their prior written approval, the Association shall not:
- (a) by act or omission seek to abandon, partition, subdivide, encumber, sell or transfer any real estate or improvements thereon which are owned, directly or indirectly, by the Association (the granting of easements for utilities or other purposes shall not be deemed a transfer within the meaning of this clause);
- (b) change the method of determining the obligations, assessments, dues or other charges which may be levied against an Owner;
- (c) fail to maintain fire and extended coverage insurance on insurable improvements in the Common Area on a current replacement cost basis in an amount not less than 100% of the insurable value as set forth in Article IX; or
- (d) use the proceeds of any hazard insurance policy covering losses to any part of the Common Area for other than the repair, replacement or reconstruction of the damaged Common Area or other common amenities.
- <u>Section 2. Additional Rights.</u> Any Mortgagee shall have the following rights, to wit:
- (a) to be furnished at least one copy of the annual financial statement and report of the Association, such annual statement and report to be furnished within ninety (90) days following the end of each fiscal year;
- (b) to be given notice by the Association of the call of any meeting of the Association's membership, and to designate a representative to attend all such meetings;
- (c) to be given prompt written notice of default under the Declaration, the Bylaws or any rules and regulations promulgated by the Association by any Owner owning a Lot

encumbered by a Mortgage held by the Mortgagee, such notice to be sent to the principal office of such Mortgagee or the place which it may designate in writing;

- (d) to be given prompt written notice of any casualty loss to the Common Areas, or loss by eminent domain or other taking of (i) the Common Areas or (ii) any Lot encumbered by a Mortgage held by the Mortgagee;
- (e) to be given prompt written notice of any lapse, cancellation or material modification of any insurance policy or fidelity bond maintained by the Association;
- (f) to be given prompt written notice of any eminent domain or condemnation proceeding affecting the Property; and
- (g) to be given prompt written notice of any action which requires the consent of all or any portion of the Mortgagees as specified herein.

Whenever any Mortgagee desires the provisions of this Section to be applicable to it, it shall serve or cause to be served written notice of such fact upon the Association by Certified Mail, return receipt requested, addressed to the Association and sent to its address stated herein, identifying the Lot or Lots upon which any such Mortgagee holds any Mortgage or identifying any Lot owned by it, together with sufficient pertinent facts to identify any Mortgage which may be held by it and which notice shall designate the place to which notices are to be given by the Association to such Mortgagee.

Section 3. Books and Records. Any Mortgagee will have the right to examine the books and records of the Association during any reasonable business hours.

Section 4. Payment of Taxes and Insurance Premiums. The Mortgagees may, jointly or singly, pay taxes or other charges which are in default and which may or have become a charge or lien against the Common Areas and may pay overdue premiums on hazard insurance policies or secure new hazard insurance coverage upon the lapse of a policy for property owned by the Association and the persons, firms or corporations making such payments shall be owed immediate reimbursement therefor from the Association.

ARTICLE XI

CONDEMNATION

Section 1. Partial Taking Without Direct Effect on Lots. If part of the Property shall be taken or condemned by any authority having the power of eminent domain, such that no Lot

is taken, all compensation and damages for and on account of the taking of the Common Area, exclusive of compensation for consequential damages to certain affected Lots, shall be paid to the Board of Directors in trust for all Owners and their Mortgagees according to the loss or damages to their respective interests in such Common Area; provided, however, that all compensation and damages for and on account of the taking of the Pier and Boatslips, shall be paid to the Board of Directors in trust for the benefit

of the affected Boat Slip Lot Owners. The Association, acting through the Board of Directors, shall have the right to act on behalf of the Owners with respect to the negotiation and litigation of issues with respect to the taking and compensation affecting the Common Area, without limitation on the right of the Owners to represent their own interests. Each Owner, by his acceptance of a deed to a Lot, hereby appoints the Association as his attorney-in-fact to negotiate, litigate or settle on his behalf all claims arising from the condemnation of the Common Area. Such proceeds shall be used to restore the Common Area with the excess, if any, to be retained by the Association and applied to future operating expenses by the Board of Directors, in its sole discretion. Nothing herein is to prevent Owners whose Lots are specifically affected by the or condemnation from joining in the condemnation ings and petitioning on their own behalf for taking proceedings consequential damages relating to loss of value of the affected Lots, or improvements, fixtures or personal property thereon, exclusive of damages relating to the Common Area. In the event that the condemnation award does not allocate consequential damages to specific Owners, but by its terms includes an award for reduction in value of Lots without such allocation, the award shall be divided between affected Owners and the Association, as their interests may appear, by the Board of Directors in its sole discretion.

Section 2. Partial or Total Taking Directly Affecting Lots. If part or all of the Property shall be taken or condemned by any authority having the power of eminent domain, such that any Lot or a part thereof (including specific easements assigned to any Lot) is taken, the Association shall have the right to act on behalf of the Owners with respect to Common Area as provided in Section 1 of this Intigal Taking Common Area as provided in Section 1 of this Article XI and the proceeds shall be payable as outlined therein. The Owners directly affected by such taking shall represent and negotiate for themselves with respect to the damages affecting their respective Lots. All compensation and damages for and on account of the taking of any one or more of the Lots, or improvements, fixtures or personal property thereon, shall be paid to the Owners of the affected Lots and their Mortgagees, as their interests may appear. If all of the Property shall be taken such that the Association no longer has reason to exist and shall thereafter be dissolved and/or liquidated, compensation and damages for and on account of the taking of the Common Area shall be distributed with the other assets of the Association in accordance with the Articles Incorporation.

Section 3. Notice to Mortgagees. A notice of any eminent domain or condemnation proceeding shall be sent to all Mortgagees who have served written notice upon the Association in accordance with Article X, Section 2 hereof.

ARTICLE XII

GENERAL PROVISIONS

Section 1. Enforcement. Declarant, being the developer of other subdivisions in the area of the Subdivision, wishes to maintain a high standard in the appearance and quality of the Subdivision. Though damages would be difficult to measure, the failure of the Owners and the Association to abide by the terms, covenants and restrictions contained in this Declaration result in irreparable damage to Declarant and its reputation. Accordingly, Declarant, during the term of this Declaration as set forth in Section 4 of this Article XII, as well as the Association or any Owner or Owners, shall have the enforce all restrictions, conditions, covenants, reservations, liens and charges now or hereafter imposed by the provisions of this Declaration by proceeding at law or in equity against any person or persons violating or attempting to violate any such restriction, covenant, reservation, lien or charge, either to restrain violation thereof or to recover damages therefor. Each Owner and the Declarant shall have all appropriate remedies at law or in equity to enforce the provisions of this Declaration and the Bylaws and any duly authorized rules and regulations governing the Development against the Association.

In addition, the Association hereby covenants and agrees that it shall exercise its power of enforcement hereunder in order to maintain a first class subdivision in appearance and quality, and that it shall, upon the request of Declarant, enforce any restriction, condition, covenant or reservation contained in this Declaration deemed by Declarant, in its sole discretion, to have been violated, using all remedies available to the Association at law or in equity. The Declarant hereby reserves the right and easement to go upon any portion of the Common Area at any time in order to repair and maintain such Common Area where needed, in Declarant's sole discretion, to bring such Common Area within the standards required by Declarant. Should Declarant so go upon the Common Area to ntenance and repairs for such purpose, the perform maintenance and repairs Association hereby agrees to reimburse Declarant in full for the cost of such maintenance and repairs, upon receipt of a statement for such cost from Declarant. Failure by Declarant, the Association or by any Owner to enforce any covenant or restriction herein contained shall in no event be deemed a waiver of the right to do so thereafter.

- Section 2. Severability. Invalidation of any one of these covenants or restrictions by judgment or court order shall in no wise affect any other provisions which shall remain in full force and effect.
- Section 3. Amendment. The covenants, conditions and restrictions of this Declaration may be amended at any time and from time to time by an agreement signed by Owners holding a majority of votes appurtenant to the Lots which are then subject to this Declaration subject to the following conditions:
- (a) all additions or amendments must be consented to by Declarant in writing so long as Declarant is the owner of any Lot in the Development;
- (b) any addition or amendment materially affecting the Boatslip Lot Owners' rights to use the Piers, Boatslips and Boatslip Path or the Boatslip or Special Boatslip Assessment provisions of this Declaration must also be approved by a vote of a majority of the votes appurtenant to the Boatslip Lots;
- (c) notwithstanding anything in this <u>Section 3</u> to the contrary, Declarant may, at Declarant's option, amend this Declaration without obtaining the consent or approval of any other person or entity if such amendment is necessary to cause this Declaration to comply with the requirements of FHA, VA, the Federal National Mortgage Association or other similar agency;
- (d) no amendment shall become effective until the instrument evidencing such change has been filed of record.
- Section 4. Term. The covenants and restrictions of this Declaration are to run with the land and shall be binding upon all parties and all persons claiming under them for a period of 25 years from the date this Declaration is recorded; after time said covenants and restrictions shall automatically extended for successive periods of ten (10) years unless an instrument signed by two-thirds (2/3) of the then Owners of the Lots, plus Declarant, has been recorded, agreeing to terminate said covenants and restrictions in whole or in part. Provided, however, that the residential use restrictions set forth in $\frac{\text{Article VIII}}{\text{Article VIII}}$, $\frac{\text{Section 1}}{\text{Section 2}}$ of this Declaration shall run with the land and shall be binding upon all parties and all persons claiming under them in perpetuity. Notwithstanding any provision in this Declaration to the contrary, Declarant's power to designate Boatslips as set forth in Article IV, Section 8, shall expire not later than twenty-one (21) years from the date of the death of the last to die of the now living grandchildren of George Herbert Walker Bush, past President of the United States.

IN WITNESS WHEREOF, the Declarant has caused this instrument to be executed by its officers thereunto duly authorized and its corporate seal to be hereunto affixed, all the day and year first above written.

WITNESSES:

Second Witness

CRESCENT RESOURCES, INC., . a South/garolina Corporation

Vice President

ATTEST:

Assistant Secretary

[CORPORATE SEAL]

STATE OF NORTH CAROLINA

COUNTY OF MECKLENBURG

Personally appeared before me, <u>Dorothy DeFabio</u>, (First Witness) and made oath that he/she saw the within named Crescent Resources, Inc. by <u>Gilbert D. Stephenson</u>, <u>Jr.</u> its Vice President, and <u>Ethelene G. Williams</u> its Assistant Secretary, Sign, Seal and as the Corporate Act and Deed deliver the within written Deed; and that he/she with <u>Sharon C. Arrowood</u> (Second Witness) witnessed the execution thereof and saw the corporate seal thereto affixed.

First Witness

Sworn to before me this 10th

day of May A.D. 1993

Tharon C. Arrowood (L.S.)

Notary Public for North Carolina

My Commission Expires: 10/13/93

[NOTARY SEAL]

DECLARATION OF COVENANTS, CONDITIONS AND RESTRICTIONS

EMERALD POINTE

DECLARATION AND PETITION FOR INCORPORATION APPLICATION HUST BE TYPEWRITTEN DO NOT FILE IN DUPLICATE

The undersigned declarants and publicance,		•
HARE	'	THE CONTRACTOR
Stephen M. Schreiner	400 South T Charlotte,	THEY ADOLES AND CITY TYON STREET. Suite 1300 NC 28201
Gilbert D. Stephenson, Jr.	4 1 · • • • · . · · · · · · · · · · · ·	
Leslie A. Lancaster	N	11
•		
ing two or more of the officers or agents appointed	to supervise or manage the officer of	merald Pointe Owners
Association, Inc.		
rected to apply for incorporation. That the taid organization holds, or desires to hol semanyaary purpose, or any two or more of said put	id, property in common for a Religious, rycem, and is not organized for the purpo	ses herelaefter to be set forth, do affirm and declars; so of the said organization, they were authorized and Educational, Social, Preserval, Charitable or other ses of profit or gale to the members, etherwise than is
love stated, or for the laturance of life, health, acci-	dest or property; and that the three days	netics in the Seneca
,	arrespaper published in the County of	·
12		s given that the aforesaid Declaration would be filed.
r sed December and Printeness further declare at IRST. Their names and recidences are as above giv ICOND. The name of the proposed Corporation is.	ed affirm: Emerald Points Owner	s' Association, Inc.
HIRD. The place at which it proposes to have its has	Aquariers or to be located in C/O Cre	scent Resources, Inc.
400 South Tryon Street, Suite	1300 is the City of Charlot	te, NC 28201
erald Points subdivision los	to forther social	activities of property owners
eraid Pointe subdivision loc	ated in Oconee County a	ind in connection therewith to
eraid Points subdivision loc rovide services to such prope	ated in Ocones County s rty owners, manage and	and in connection therewith to
eraid Points subdivision loc rovide services to such prope and administer and enforce all abdivision.	atted in Oconee County a city owners, manage and covenants and restrict	and in connection therewith to maintain their common properties tions imposed on Emerald Pointe
eraid Pointe subdivision loc rovide services to such prope nd administer and enforce all ubdivision.	atted in Oconee County a city owners, manage and covenants and restrict	and in connection therewith to maintain their common properties tions imposed on Emerald Pointe
eraid Pointe subdivision loc rovide services to such prope nd administer and enforce all ubdivision.	atted in Oconee County a city owners, manage and covenants and restrict	and in connection therewith to maintain their common properties tions imposed on Emerald Pointe
ovide services to such proper d administer and enforce all	atted in Oconee County a city owners, manage and covenants and restrict	and in connection therewith to maintain their common properties tions imposed on Emerald Pointe
raid Points subdivision loc rovide services to such prope ad administer and enforce all lodivision. TH. The names and residence of all Managers, 1	ested in Oconee County a erty owners, manage and covenants and restrict Trussess, Directors or other officers, are	and in connection therewith to maintain their common properties ions imposed on Emerald Points as fellows:
raid Points subdivision loc rovide services to such prope ad administer and enforce all lodivision. TH. The names and residence of all Managers, 1	exted in Oconee County a exty owners, manage and covenants and restrict Trussen, Directors or other officers, are	and in connection therewith to maintain their common properties tions imposed on Emerald Points a fellows ADDRESS 400 South Tryon St., Suit
read Pointe subdivision loc rovide services to such prope and administer and enforce all abdivision. TH. The same and remarks of all Managers, the MAMES	exted in Oconee County a erry owners, manage and covenants and restrict Trussen, Directors or other officers, are TITLE Director	and in connection therewith to maintain their common properties tions imposed on Emerald Points as fellows:
raid Points subdivision loc covids services to such prope id administer and enforce all bdivision. TH. The names and renderes of all Managers, to MAMES tephen H. Schreiner	ested in Oconee County a erty owners, manage and covenants and restrict Trussess, Directors or other officers, are	ADDRESS 400 South Tryon St., Suit Charlotte, NC 28201
raid Points subdivision loc rovide services to such prope ad administer and enforce all abdivision. TH. The name and remines of all Managers, in MAMES tephen M. Schreiner ilbert D. Stephenson, Jr.	ested in Oconee County active owners, manage and covenants and restrict Trument, Directors or other efficient, are TITLE Director Director	ADDRESS 400 South Tryon St., Suit Charlotte, NC 28201
raid Pointe subdivision loc rovide services to such prope nd administer and enforce all libdivision. TH. The same and remines of all Managers, to NAMES tephen H. Schreiner ilbert D. Stephenson, Jr.	exted in Oconee County a erry owners, manage and covenants and restrict Trussen, Directors or other officers, are TITLE Director	ADDRESS 400 South Tryon St., Suit Charlotte, NC 28201 Charlotte, NC 28201
eraid Pointe subdivision loc rovide services to such prope and administer and enforce all abdivision. TH. The same and remines of all Managers, to NAMES tephen M. Schreiner ilbert D. Stephenson, Jr. eslie A. Lancaster	ested in Oconee County active owners, manage and covenants and restrict Trussen, Directors or other officers, are TITLE Director Director	ADDRESS 400 South Tryon St., Suit Charlotte, NC 28201 400 South Tryon St., Suit Charlotte, NC 28201
raid Points subdivision loc rovide services to such prope and administer and enforce all bodivision. TH. The same and remines of all Managers, to RAMES tephen M. Schreiner ilbert D. Stephenson, Jr. eslie A. Lancaster TM. That they denote to be incorporated as purpose.	ested in Oconee County a crty owners, manage and covenants and restrict frument, Directors or other officers, are Director Director Director	ADDRESS 400 South Tryon St., Suit Charlotte, NC 28201 Charlotte, NC 28201
raid Points subdivision loc rovide services to such prope ad administer and enforce all libdivision. TH. The names and studences of all Managers, ' HAMES tephen M. Schreiner ilbert D. Stephenson, Jr. eslie A. Lancaster TH. That they draws to be incorporated in purposes, ' therefore your priminants gray that the Secretary of	nated in Oconee County and arty owners, manage and covenants and restrict Trusters, Directors or other officers, are TITLE Director Director	ADDRESS 400 South Tryon St., Suit Charlotte, NC 28201 400 South Tryon St., Suit Charlotte, NC 28201 400 South Tryon St., Suit Charlotte, NC 28201
revide services to such proper and administer and enforce all libdivision. TH. The names and remisees of all Managers, the same and remisees and same	pirector Director Director Director Association State do town to the efermination of State do town to the efermination of the efermination of State do town to the effect of the	ADDRESS 400 South Tryon St., Suit Charlotte, NC 28201 400 South Tryon St., Suit Charlotte, NC 28201 400 South Tryon St., Suit Charlotte, NC 28201
raid Pointe subdivision loc rovide services to such prope and administer and enforce all libdivision. TH. The names and remisses of all Managers, in NAMES tephen M. Schreiner ilbert D. Stephenson, Jr. eslie A. Lancaster TH. That they dense so be incorporated in purpose Therefore your primineers pray that the Secretary of Emerald Po:	rested in Oconee County a rety owners, manage and covenants and restrict Trussen, Directors or other officers, are Director Director Director Director Association of State to Stat	ADDRESS 400 South Tryon St., Suite Charlotte, NC 28201
THE That they deture to be incorporated in purpose. THE That they deture to be incorporated in purpose. The That they deture to be incorporated in purpose. The That they deture to be incorporated in purpose. The That they deture to be incorporated in purpose. The That they deture to be incorporated in purpose. The That they deture to be incorporated in purpose. The That they deture to be incorporated in purpose. The That they deture to be incorporated in purpose. The That they deture to be incorporated in purpose. The That they deture to be incorporated in purpose. The That they deture to be incorporated in purpose. The That is a second to be incorporated in the Second to the Se	privileges and immunities, and subsers set of immunities and restrict trussers, Directors or other officers, are director Director Director	ADDRESS 400 South Tryon St., Suit Charlotte, NC 28201
TH. That they dense so be incorporated in purpose. TH. That they dense so be incorporated in purpose. TH. That they dense so be incorporated in purpose. TH. That they dense so be incorporated in purpose. TH. That they dense so be incorporated in purpose. TH. That they dense so be incorporated in purpose. Therefore your printeness pray that the Secretary (This is a secretary of the secre	Ested in Oconee County a crty owners, manage and covenants and restrict Trussen, Directors or other officers, are TITLE Director Director Director Director Of State do issue to the efermination of State do issue of American privileges and immunities, and tub just to the increparation of State, to provide for the increparation of State, and for amending the Charlers of a county and for amending the Charlers of a county of the state of the	ADDRESS 400 South Tryon St., Suite Charlotte, NC 28201
revide services to such proper and administer and enforce all libdivision. TH. The sames and remisses of all Managers, the same and remisses of all Managers, the same and remisses of all Managers, the same and remisses of all sames and remisses of all Managers, the same and the same an	TITLE Director Director Director State de taue to the efermid inte Owners 1 Associati Divines and immunities, and subject to the temperature of the same and the same, and for amenda the temperature of the same and the same, and for amending the Charters of the same and	ADDRESS 400 South Tryon St., Suit Charlotte, NC 28201 400 South Tryon St., Suit Charlotte, NC 28201 400 South Tryon St., Suit Charlotte, NC 28201 400 South Tryon St. Suit Charlotte, NC 28201
eraid Pointe subdivision loc rovide services to such prope nd administer and enforce all ubdivision. FIM. The name and renderms of all Managers, ' MAMES tephen M. Schreiner ilbert D. Stephenson, Jr. eslie A. Lancaster TM. That they desire to be incorporated in purposes Wherefore your priminers pray that the Secretary of Emerald Po:	rested in Oconee County a rety owners, manage and covenants and restrict rusters, Directors or other officers, are proceed to the control of State de tous to the effect of the control of State de tous to the effect of the control of State loss of the control of the con	ADDRESS 400 South Tryon St., Suite Charlotte, NC 28201

......

. . . : ...

EXHIBIT "C"
TO
DECLARATION
FOR
EMERALD POINTE

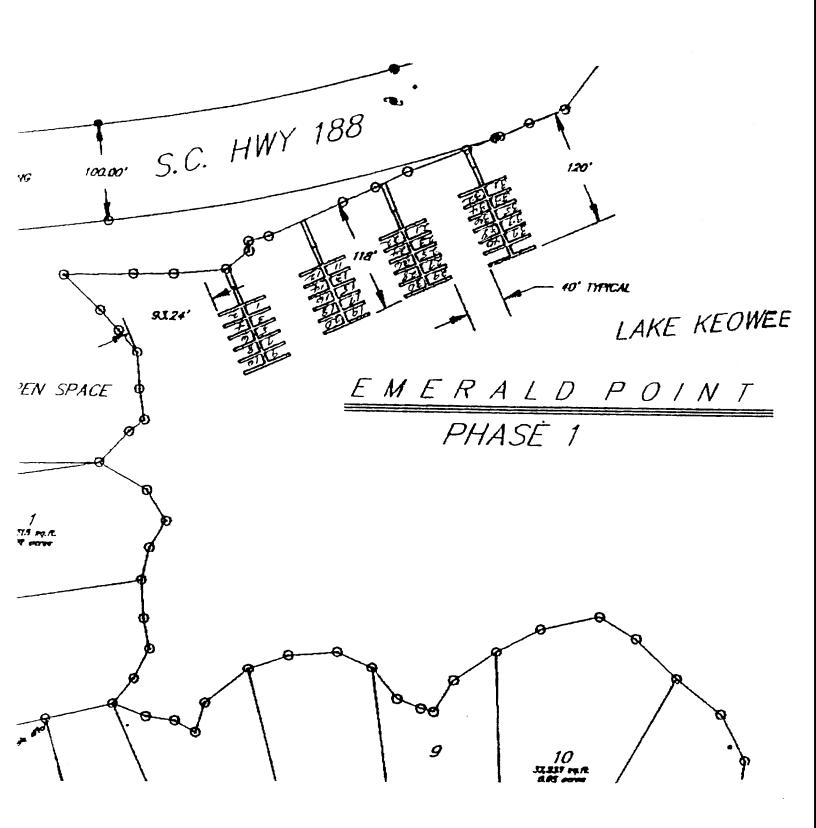


EXHIBIT "D"
TO
DECLARATION
FOR
EMERALD POINTE

EXHIBIT D

TO

DECLARATION FOR EMERALD POINTE

EROSION CONTROL PRACTICES (Page 1 of 4)

Each Owner shall be responsible for causing the following minimum erosion control practices to be implemented and maintained throughout the course of all earth-disturbing operations until the time of final seeding:

a. Roadway and Homesite Construction Entrance.

Prior to the start of any earth-disturbing operation, a stone construction entrance shall be installed on the building site (the "Construction Entrance"). The Construction Entrance shall: (i) if possible, be installed in the same location as the proposed driveway so as to minimize the amount of disturbed area; (ii) extend a minimum of 50 feet from an existing roadway; and (iii) be installed, preserved and replaced, if necessary, in accordance with the standards more particularly set forth on page 2 of this Exhibit D.

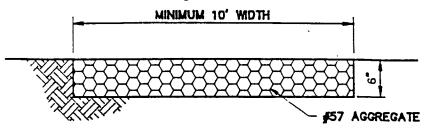
b. Silt Control Devices.

Prior to the start of any earth-disturbing operation, a diversion ditch and rock check dam shall be constructed and maintained on the building site (collectively "Silt Control Devices"). The Silt Control Devices shall be located at the boundary of the estimated disturbed area as set forth more particularly on page 3 of this Exhibit D and shall be constructed, preserved and replaced, if necessary, in accordance with the standards set forth on page 4 of this Exhibit D.

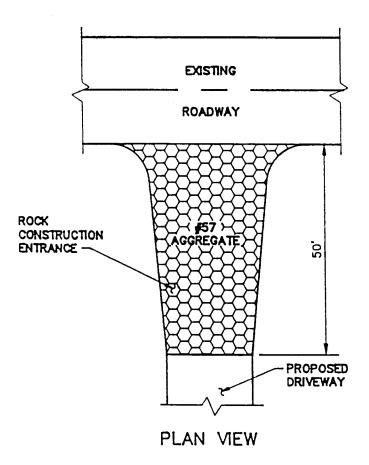
EXHIBIT D

TO

DECLARATION FOR EMERALD POINTE EROSION CONTROL PRACTICES (Page 2 of 4)



ELEVATION MEW



ROADWAY AND HOMESITE CONSTRUCTION ENTRANCE DETAIL

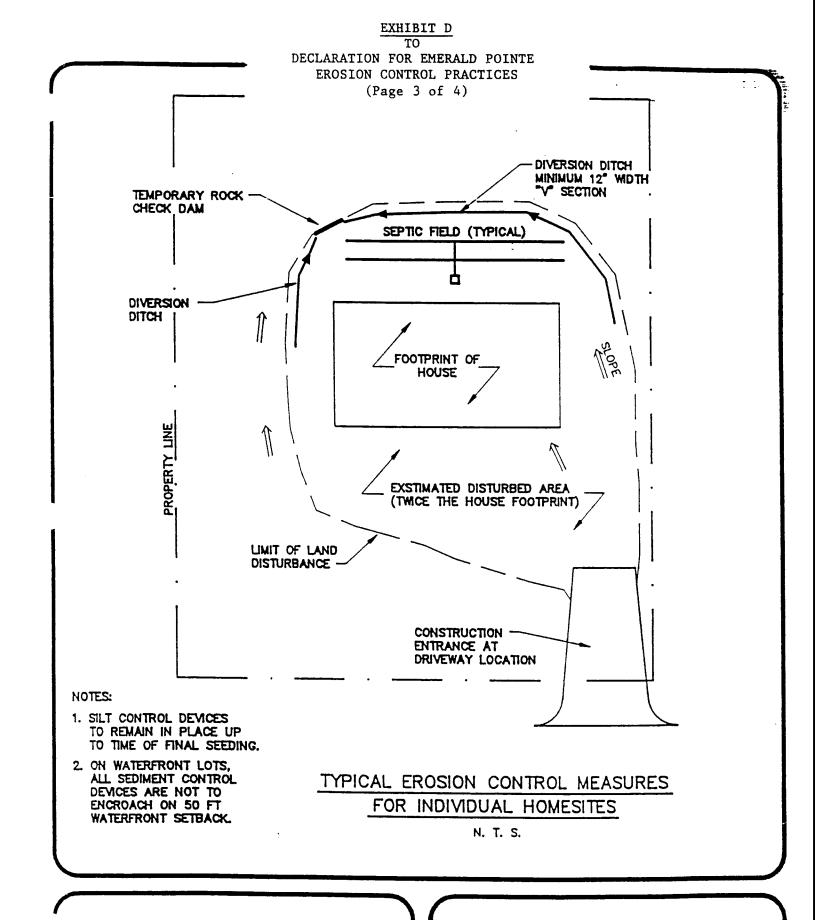
N. T. S.

CRESCENT RESOURCES

INC

P.O. BOX 1003 CHARLOTTE, NC 28201 **PROJECT**

Emerald Pointe



CRESCENT RESOURCES INC

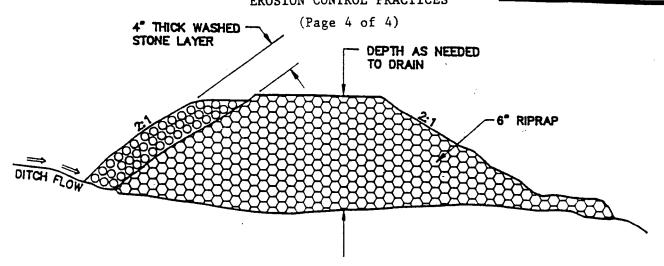
P.O. BOX 1003 CHARLOTTE, NC 28201

PROJECT

Emerald Pointe

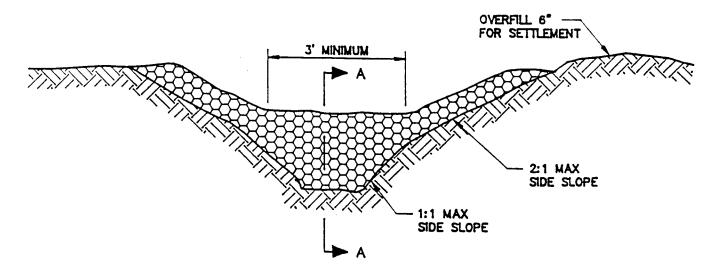
TO

DECLARATION FOR EMERALD POINTE EROSION CONTROL PRACTICES



SECTION A-A

N. T. S.



DITCH SECTION N. T. S.

ROCK CHECK DAM

CRESCENT RESOURCES

INC

P.O. BOX 1003 CHARLOTTE, NC 28201 **PROJECT**

Emerald Pointe



SECOND SUPPLEMENTAL DECLARATION OF COVENANTS, CONDITIONS AND RESTRICTIONS FOR EMERALD POINTE PHASE III



THIS SECOND SUPPLEMENTAL DECLARATION OF COVENANTS, CONDITIONS AND RESTRICTIONS FOR EMERALD POINTE PHASE III (this "Second Supplemental Declaration") is made effective this 24th day of November, 1993 by CRESCENT RESOURCES, INC., a South Carolina corporation ("Declarant").

Statement of Purpose

- A. Declarant has previously filed the Declaration of Covenants, Conditions and Restrictions Emerald Pointe in Book 739, Page 203 (the "Declaration") and the Supplemental Declaration of Covenants, Conditions and Restrictions for Emerald Pointe in Book 754, Page 60 and the Amendment to Declaration or Covenants, Conditions and Restrictions for Emerald Pointe in Book 754, Page 63 (the "Amendment"), in the Office of the Clerk of Court for Oconee County. Capitalized terms not defined herein shall have the same meaning as set forth in the Declaration.
- B. Article II, Section 2, Paragraph (a) of the Declaration provides that Declarant shall have the right to bring within the coverage of the Declaration Additional Property and Boatslips by Supplemental Declaration.
- C. Declarant desires to bring the Additional Property designated as Lots numbered 1 through 17 on the Plat of the Survey entitled "Emerald Pointe III" and recorded in Map Book A256, Page _____, in the Office of the Clerk of Court for Oconee County (the "Additional Lots") within the coverage of the Declaration.
- D. Declarant desires to bring nine (9) additional Boatslips designated as Boatslip numbers $\frac{19}{27}$ through $\frac{27}{27}$ on Exhibit C to the Declaration within the coverage of the Declaration (the "Additional Boatslips").

NOW, THEREFORE, Declarant, by this Second Supplemental Declaration, declares that:

1. Additional Lots and Additional Boatslips made subject to Declaration. The Additional Lots and the Additional Boatslips shall he held, transferred, sold, conveyed and occupied subject to the Declaration as supplemented and amended and this Second

DRAWN BY AND MAIL TO:

Parker, Poe, Adams & Bernstein
101 West St. John Stroet, Suite 203
Spartanburg, SC 29306

Man 21 4 23 PM '94
SACLES OF COURT
CLERK OF COURT

398(11/12/93)

Supplemental Declaration, the provisions of which shall run with the title to the Additional Lots and Additional Boatslips and be binding upon and inure to the benefit of all parties having or acquiring any right, title or interest in the Additional Lots and Additional Boatslips, or any part thereof, their heirs, successors and assigns.

2. Covenants Remaining in Force and Effect. All covenants, conditions and restrictions and easements established by and contained in the Declaration as supplemented and amended shall remain in full force and effect, as supplemented hereby, and shall apply to the Additional Lots and Additional Boatslips and as applicable.

IN WITNESS WHEREOF, Declarant has caused this Second Supplemental Declaration to be duly executed effective the date first written above.

WITNESSES:

July Durku

Second Wikness

CRESCENT RESOURCES, INC., a South Arplina Corporation

Vice President

ATTEST:

Assistant Secretary

[CORPORATE SEAL]

STATE OF NORTH CAROLINA

COUNTY OF MECKLENBURG

Personally appeared before me, Judy Burkeen , (First Witness) and made oath that he/she saw the within named Crescent Resources, Inc. by Gilbert D. Stephenson, Jr. its Vice President, and Stephen G. De May its Assistant Secretary, Sign, Seal and as the Corporate Act and Deed deliver the within written Deed; and that he/she with Kevin H. Lambert (Second Witness) witnessed the execution thereof and saw the corporate seal thereto affixed.

My Commission Expires: 10/13/98

[NOTARY SEAL]

-2-

398(11/12/93)



AMENDMENT TO DECLARATION OF COVENANTS, CONDITIONS AND RESTRICTIONS FOR EMERALD POINTE

THIS AMENDMENT to Declaration of Covenants, Conditions and Restrictions (this "Amendment") is made effective this ____ day of November, 1993, by CRESCENT RESOURCES, INC., a South Carolina corporation ("Declarant").

WITMESSETH

WHEREAS, Declarant has previously filed that certain Declaration of Covenants, Conditions and Restrictions for Emerald Pointe, recorded in Book 739, Page 203 in the office of the Clerk of Court for Oconee County, South Carolina (the "Declaration"), and that certain Supplemental Declaration of Covenants, Conditions and Restrictions for Emerald Pointe recorded in Book A 232, Page 5, in the office of the Clerk of Court for Oconee County, South Carolina (the "Supplemental Declaration");

WHEREAS, the Declaration and the Supplemental Declaration establish certain covenants, conditions, restrictions and easements with respect to the property described therein;

WHEREAS, Article XII, Section 3 of the Declaration provides that the covenants, conditions and restrictions of the Declaration may be amended at any time by an agreement signed by the Owners holding a majority of votes appurtenant to the Lots which are then subject to the Declaration;

WHEREAS, Declarant holds a majority of the votes appurtenant to the Lots which are currently subject to the Declaration; and

WHEREAS, Declarant desires to amend Article VIII, Section 13 of the Declaration so as to allow television and radio reception antennas, satellite dishes or discs to be erected and maintained upon the Lots under certain conditions.

 ${\bf NOW}, {\bf THEREFORE}, {\bf Declarant \ hereby \ amends \ the \ Declaration \ as}$ follows:

1. Antennas, Satellite Dishes or Discs. Article VIII, Section 13 of the Declaration is hereby amended to read:

DRAWN BY AND MAIL TO:

Parker, Poe, Adams & Bernstein 101 West St. John Street, Suite 203 Spartanburg, SC 29306 DEC 1 12 34 PM '93
CLERE X CHURT

No freestanding radio or television transmission or reception towers, antennas, discs or satellite dishes may be erected or maintained closer than seventy-five (75) feet to the boundary line of Lake Keowee, or within the front or sideyard setback line of any Lot, or within any area of the Lot which is visible from the Public Roads. All satellite dishes and discs greater than two (2) feet in diameter must be of the black mesh variety. Notwithstanding the foregoing, customary pole and boom roof-mounted antennas which may extend not more than ten (10) feet above the highest roof line ridge of the house are permitted.

2. Declaration in Full Force and Effect.

All other terms, conditions and provisions of the Declaration shall remain in full force and effect as amended hereby.

IN WITNESS WHEREOF, Declarant has caused this Amendment to be duly executed by its officers duly authorized and its corporate seal to be hereunto affixed effective the date first above written.

IN WITNESS WHEREOF, Declarant has caused this Supplemental Declaration to be duly executed effective the date first written above.

WITNESSES:

Second First Witness

F.R STSecond Wichness

CRESCENT RESOURCES, INC., a South farolina Corporation

By: Vice President

ATTEST:

Ethelexe AWilliams
Assistant Secretary

[CORPORATE SEAL]

DEC 1 12 34 PN '93

DEC 1 12 34 PN '93

CLERK OF SOURT

First Witness

STATE OF NORTH CAROLINA

COUNTY OF MECKLENBURG

Personally appeared before me, <u>Dorthy De Fabio</u>, (First Witness) and made oath that he/she saw the within named Crescent Resources, Inc. by <u>Gilbert D. Stephenson</u>, <u>Jr.</u> its Vice President, and <u>Ethelene G. Williams</u> its Assistant Secretary, Sign, Seal and as the Corporate Act and Deed deliver the within written Deed; and that he/she with <u>Stephen(M. Schreiner</u> (Second Witness) witnessed the execution thereof and saw the corporate seal thereto affixed.

Sworn to before me this 10th
day of November A.D. 1993
Sharon C Arrawood (L.S.)
Notary Public for North Carolina

My Commission Expires: 10/13/98

[NOTARY SEAL]

11737

SUPPLEMENTAL DECLARATION OF COVENANTS, CONDITIONS AND RESTRICTIONS FOR EMERALD POINTE



THIS SUPPLEMENTAL DECLARATION OF COVENANTS, CONDITIONS AND RESTRICTIONS FOR EMERALD POINTE (the "Supplemental Declaration") is made effective this 3rd day of September, 1993 by CRESCENT RESOURCES, INC., a South Carolina corporation ("Declarant").

Statement of Purpose

- A. Declarant has previously filed the Declaration of Covenants, Conditions and Restrictions Emerald Pointe in Book 739, Page 203 (the "Declaration"), in the Office of the Clerk of Court for Oconee County. Capitalized terms not defined herein shall have the same meaning as set forth in the Declaration.
- B. Article II, Section 2, Paragraph (a) of the Declaration provides that Declarant shall have the right to bring within the coverage of the Declaration Additional Property and Boatslips by Supplemental Declaration.
- C. Article II, Section 2, Paragraph (b) of the Declaration provides that any Supplemental Declaration may contain complementary additions to the covenants contained in the Declaration to reflect the different character of the Additional Property.
- D. Declarant desires to bring the Additional Property designated as Lots numbered 1 through 17 on the Plat of the Survey entitled "Emerald Pointe II" and recorded in Map Book A233, Page 5, in the Office of the Clerk of Court for Oconee County (the "Additional Lots") within the coverage of the Declaration.
- E. Declarant desires to bring six (6) additional Boatslips designated as Boatslip numbers 13 through 18 on Exhibit C to the Declaration within the coverage of the Declaration (the "Additional Boatslips").
- NOW, THEREFORE, Declarant, by this Supplemental Declaration, declares that:
- 1. Additional Lots and Additional Boatslips made subject to Declaration. The Additional Lots and Additional Boatslips shall be held, transferred, sold, conveyed and occupied subject to the Declaration and this Supplemental Declaration, the provisions of which shall run with the title to the Additional

DRAWN BY AND MAIL TO:

Parker, Poe, Adams & Bernstein 101 West St. John Street, Suite 203 Spartanburg, SC 29306 THIS SHEET S

-1-

316(8-25-93)

Lots and Additional Boatslips and be binding upon and inure to the benefit of all parties having or acquiring any right, title or interest in the Additional Lots and Additional Boatslips, or any part thereof, their heirs, successors and assigns.

- 2. Additional Entrance Monument Easement. In addition to the Entrance Monument Easement reserved by Declarant in Article VIII, Section 10 of the Declaration, Declarant hereby reserves additional non-exclusive, perpetual easements for the purpose of landscaping and maintaining an entryway and erecting and maintaining Entrance Monuments for the Subdivision over the portions of Lot 1 and Lot 17 labeled "Entrance Monument Easement" as shown on the map of Emerald Pointe II. This Entrance Monument Easement is hereby reserved by Declarant for itself, its successors and assigns and granted Association. Declarant or the Association shall erect and the Association shall maintain a stone monument with an entrance sign upon the Entrance Monument Easement. Entrance signs shall be built in compliance with applicable governmental standards for signs.
- 3. <u>Covenants Remaining in Force and Effect.</u> All covenants, conditions and restrictions and easements established by and contained in the Declaration shall remain in full force and effect, as supplemented hereby, and shall apply to the Additional Lots and as applicable.

IN WITNESS WHEREOF, Declarant has caused this Supplemental Declaration to be duly executed effective the date first written above.

WITNESSES:

First Witness

Sharon C Arronood

Second Witness

CRESCENT RESOURCES, INC., a South Carolina Corporation

Vice President

ATTEST:

Ethelexe & Williams

Assistant Secretary

[CORPORATE SEAL]

DEC 1 12 34 PH '93

OCCUPATION OF THE SALLS OF THE SALLS

First Witness

STATE OF NORTH CAROLINA

COUNTY OF MECKLENBURG

Personally appeared before me, Dorothy DeFabio

(First Witness) and made oath that he/she saw the within named Crescent Resources, Inc. by Gilbert D. Stephenson, Jr. its Vice President, and Ethelene G. Williams its Assistant Secretary, Sign, Seal and as the Corporate Act and Deed deliver the within written Deed; and that he/she with Sharon C. Arrowood (Second Witness) witnessed the execution thereof and saw the corporate seal thereto affixed.

Sworn to before me this 3rd

day of September A.D. 1993

Tharm C Arrowood (L.S.)

Notary Public for North Carolina

My Commission Expires: 10/13/93

[NOTARY SEAL]

PILES EOR RECORD

m- Farbon Firm (Env.) 2600 Charlotte Plane R E V I S

BOOK 0759 PAGE BOCK U754 PAGE

REVISED

AMENDMENT TO DECLARATION OF 2 8344 COVENANTS, CONDITIONS AND RESTRICTIONS

FOR EMERALD POINTE

JEN ZÍ

THIS AMENDMENT to Declaration of Covenants, Conditions and Restrictions (this "Amendment") is made effective this 10th day of November, 1993, by CRESCENT RESOURCES, INC., a South Carolina corporation ("Declarant").

WITNESSETH

WHEREAS, Declarant has previously filed that Declaration of Covenants, Conditions and Restrictions Emerald Pointe, recorded in Book 739, Page 203 in the office of the Clerk of Court for Oconee County, South Carolina (the "Declaration"), and that certain Supplemental Declaration of Covenants, Conditions and Restrictions for Emerald Pointe Book 754, recorded in Brook ALAS // Page // Local for Oconee County, South Carolina (the "Supplemental") Declaration");



WHEREAS, the Declaration and the Supplemental Declaration establish certain covenants, conditions, restrictions easements with respect to the property described therein;

WHEREAS, Article XII, Section 3 of the Declaration provides the covenants, conditions and restrictions of the Declaration may be amended at any time by an agreement signed by the Owners holding a majority of votes appurtenant to the Lots which are then subject to the Declaration;

WHEREAS, Declarant holds а majority of the appurtenant to the Lots which are currently subject to the Declaration; and

WHEREAS, Declarant desires to amend Article VIII, Section 13 of the Declaration so as to allow television and radio reception antennas, satellite dishes or discs to be erected and maintained upon the Lots under certain conditions.

NOW, THEREFORE, Declarant hereby amends the Declaration as follows:

Antennas, Satellite Dishes or Discs. Section 13 of the Declaration is hereby amended to read:

DRAWN BY AND MAIL TO:

Parker, Poe, Adams & Bernstein 101 West St. John Street, Suite 203 Spartanburg, SC 29306

s document has been re-recorded for the sole purpose of: (i) filling in the date in paragraph one; and (ii) correcting the book and page number of the Supplemental Declaration of Covenants, Conditions and Restrictions for Emerald Pointe.

No freestanding radio or television transmission or reception towers, antennas, discs or satellite dishes may be erected or maintained closer than seventy-five (75) feet to the boundary line of Lake Keowee, or within the front or sideyard setback line of any Lot, or within any area of the Lot which is visible from the Public Roads. All satellite dishes and discs greater than two (2) feet in diameter must be of the black mesh variety. Notwithstanding the foregoing, customary pole and boom roof-mounted antennas which may extend not more than ten (10) feet above the highest roof line ridge of the house are permitted.

2. Declaration in Full Force and Effect.

All other terms, conditions and provisions of the Declaration shall remain in full force and effect as amended hereby.

IN WITNESS WHEREOF, Declarant has caused this Amendment to be duly executed by its officers duly authorized and its corporate seal to be hereunto affixed effective the date first above written.

IN WITNESS WHEREOF, Declarant has caused this Supplemental Declaration to be duly executed effective the date first written above.

WITNESSES:

econ First Witness

First Second Witness

CRESCENT RESOURCES, INC., a South Carolina Corporation

By: Vice President

ATTEST:

Ethelene Stelleams

Assistant Secretary

[CORPORATE SEAL]

DEC 1 12 34 PM "Y3
CLERK OF COURT

BOOK 0759 PAGE 084

BOOK 0754 FAGE 065

First Witness

STATE OF NORTH CAROLINA

COUNTY OF MECKLENBURG

Personally appeared before me, <u>Dorthy De Fabio</u>, (First Witness) and made oath that he/she saw the within named Crescent Resources, Inc. by <u>Gilbert D. Stephenson</u>, <u>Jr.</u> its Vice President, and <u>Ethelene G. Williams</u> its Assistant Secretary, Sign, Seal and as the Corporate Act and Deed deliver the within written Deed; and that he/she with <u>Stephen M. Schreiner</u> (Second Witness) witnessed the execution thereof and saw the corporate seal thereto affixed.

Sworn to before me this <u>10th</u>
day of <u>November</u> A.D. 19<u>93</u>

<u>Sharm C Arrawood</u> (L.S.)
Notary Public for North Carolina

My Commission Expires: 10/13/98

[NOTARY SEAL]

FOR ZI III 23 AH 'SI
SALERIA SUNTY
CLERAS SOURTY

ELERK U. COURT CLERK U. COURT SALL SALT SALL SMITH

16_BLK 01_PARC,001 126

SECOND AMENDMENT TO DECLARATION OF COVENANTS, CONDITIONS AND RESTRICTIONS FOR EMERALD POINTE



SECOND AMENDMENT to Declaration THIS of Covenants, Conditions and Restrictions (this "Amendment") is made effective day of ____ March , 1994, by CRESCENT RESOURCES, INC., a South Carolina corporation ("Declarant").

WITNESSETH

WHEREAS, Declarant has previously filed that Declaration of Covenants, Conditions and Restrictions for Emerald Pointe, recorded in Book 739, Page 203 in the office of the Clerk of Court for Oconee County, South Carolina (the "Declaration"), that certain Supplemental Declaration Covenants, Conditions and Restrictions for Emerald Pointe recorded in Book 754, Page 60, in the aforesaid office (the "Supplemental Declaration"), the Amendment to Declaration of Covenants, Conditions and Restrictions for Emerald Pointe in Page 63, in the aforesaid office (the Amendment"), the Revised Amendment to Declaration of Covenants, Conditions and Restrictions for Emerald Pointe in Book 759, Page 282, in the aforesaid office (the "Revised First Amendment"), and the Second Supplemental Declaration of Covenants, Conditions and Restrictions For Emerald Pointe Phase III in Book 765, Page 79, n the aforesaid office (the "Second Supplemental Declaration");

WHEREAS, the Declaration, as amended and supplemented, establishes certain covenants, conditions, restrictions and casements with respect to the property described therein;

WHEREAS, Article XII, Section 3 of the Declaration provides **≹**hat the covenants, conditions and restrictions of Declaration may be amended at any time by an agreement signed by the Owners holding a majority of votes appurtenant to the Lots which are then subject to the Declaration;

WHEREAS, Declarant holds а majority of the appurtenant to the Lots which are currently subject to the Declaration; and

WHEREAS, Declarant desires to amend Article XI, Section 1 of the Declaration so as to correct a typographical error in the first sentence of Section 1.

NOW, THEREFORE, Declarant hereby amends the Declaration as follows:

DRAWN BY AND MAIL TO:

Parker, Poe, Adams & Bernstein 101 West St. John Street, Suite 203

Spartanburg, SC 29306

464(3/29/94)

Recorded this 12 day of 2

- 1 -

- 1. Amendment to Article XI, Section 1. Article VIII, Section 13 of the Declaration is hereby amended by inserting the following phrase after the word "Boatslips" at the end of the sentence: "shall be paid to the Board of Directors in trust for the benefit of the affected Boatslip Lot Owners."
- 2. <u>Declaration in Full Force and Effect</u>. All other terms, conditions and provisions of the Declaration shall remain in full force and effect as amended hereby.

IN WITNESS WHEREOF, Declarant has caused this Amendment to be duly executed by its officers duly authorized and its corporate seal to be hereunto affixed effective the date first above written.

IN WITNESS WHEREOF, Declarant has caused this Amendment to be duly executed effective the date first written above.

WITNESSES:

July Bulhur

First Witness

Aut Su John

CRESCENT RESOURCES, INC., a South Carolina Corrotation

Vice President

ATTEST:

By.

Assistant Secretary

[CORPORATE SEAL]

STATE OF NORTH CAROLINA COUNTY OF MECKLENBURG

Watness

Second

Personally appeared before me, <u>Judy Burkeen</u>, (First Witness) and made oath that he/she saw the within named Crescent Resources, Inc. by <u>Gilbert D. Stephenson</u>, Jr. its Vice President, and <u>Stephen G. De May</u> its Assistant Secretary, Sign, Seal and as the Corporate Act and Deed deliver the within written Deed; and that he/she with <u>Dorothy De Fabio</u> (Second Witness) witnessed the execution thereof and saw the corporate seal thereto affixed.

Sworn to before me this 31st
day of March A.D. 1994

Sharam C. Hraward (L.S.)
Notary Public for North Carolina

First Witness

My Commission Expires: 10/13/98

[NOTARY SEAL]

ER.

- 2 -

464(3/29/94)

10.00/ ERA Central Jones, S.C. 29672



THIRD SUPPLEMENTAL DECLARATION OF COVENANTS, CONDITIONS AND RESTRICTIONS FOR EMERALD POINTE PHASE IV

THIS THIRD SUPPLEMENTAL DECLARATION OF COVENANTS, CONDITIONS AND RESTRICTIONS FOR EMERALD POINTE PHASE IV (this "Third Supplemental Declaration") is made effective this 19thday of January, 1995 by CRESCENT RESOURCES, INC., a South Carolina corporation ("Declarant").

Statement of Purpose

- A. Declarant has previously filed the Declaration of Covenants, Conditions and Restrictions Emerald Pointe in Book 739, Page 203 (the "Declaration") and the Supplemental Declaration of Covenants, Conditions and Restrictions for Emerald Pointe in Book 754, Page 60 (the "First Supplemental Declaration") and the Amendment to Declaration of Covenants, Conditions and Restrictions for Emerald Pointe in Book 754, Page 63 (the "Amendment"), and the Second Supplemental Declaration of Covenants, Conditions and Restrictions for Emerald Pointe in Book 765, Page 79, all in the Office of the Clerk for Oconee County. Capitalized terms not defined herein shall have the same meaning as set forth in the Declaration as previously supplemented and amended.
- B. Article II. Section 2, Paragraph (a) of the Declaration provides that Declarant shall have the right to bring within the coverage of the Declaration Additional Property and Boatslips by Supplemental Declaration.
- C. Declarant desires to bring the Additional Property designated as Lots numbered 1 through 8 on the Plat of Survey entitled "Emerald Pointe IV" and recorded in Map Book 13:1, Page 1, in the Office of the Clerk of Court for Oconee County (the "Additional Lots") within the coverage of the Declaration.
- D. Declarant desires to bring <u>nine</u> (<u>9</u>) additional Boatslips designated as Boatslip numbers <u>28</u> through <u>36</u> on <u>Exhibit C</u> to the Declaration within the coverage of the Declaration (the "Additional Boatslips").

DRAWN BY AND MAIL TO:
Brent M. Milgrom, Jr.
Parker, Poc. Adams & Bernstein L.L.P.
2500 Charlotte Plaza
Charlotte, NC 28244

AGR/50591-1 1-6-95 Recorded this 26 day of COR 19 95

Book 95 Fage 50 4 118

Fae

K. A. Williams

Auditor, Oconee County, S.C.

NOW, THEREFORE, Declarant, by this Third Supplemental Declaration, declares that:

- 1. Additional Lots and Additional Boatslips made subject to Declaration. The Additional Lots and the Additional Boatslips shall be held, transferred, sold, conveyed and occupied subject to the Declaration as supplemented and amended and this Third Supplemental Declaration, the provisions of which shall run with the title to the Additional Lots and Additional Boatslips and be binding upon and inure to the benefit of all parties having or acquiring any right, title or interest in the Additional Lots and Additional Boatslips, or any part thereof, their heirs, successors and assigns.
- 2. <u>Covenants Remaining in Force and Effect</u>. All covenants, conditions and restrictions and easements established by and contained in the Declaration as previously supplemented and amended shall remain in full force and effect, as supplemented hereby, and shall apply to the Additional Lots and Additional Boatslips and as applicable.

IN WITNESS WHEREOF. Declarant has caused this Third Supplemental Declaration to be duly executed effective the date first written above.

WITNESSES:

First Witness

Second Witness

CRESCENT RESOURCES, INC., a

South Carfflina corporation

Vice President

ATTEST:

Assistant Secretary

(CORPORATE SEAL)

STATE OF NORTH CAROLINA

COUNTY OF MECKLENBURG

Personally appeared before me.	
(First Witness) and made oath that he/she Gibert D. Stephenson	saw the within named Crescent Resources, Inc. by , its Vice President, and
Ethelene G. Williams	, its Assistant Secretary, sign, seal and as
the Corporate Act and Deed deliver the wi	thin written Deed; and that he/she with
Susan L. Foster	, (Second Witness) witnessed the
execution thereof and saw the corporate se	ral thereto affixed.
Sworn to before me this 19th day of January A.D. 1995 Little William A.D. 1995 Notary Public for North Carolina	First Witness

My commission expires: October 27, 1998

[NOTARY SEAL]

BOOK 1276 PAGE 244

2315. Main St 2315. Main St Suite 225 Swdevsm, 50 296 AMENDMENT TO DECLARATION OF Prodevsm, 50 COVENANTS, CONDITIONS AND RESTRICTIONS FOR EMERALD POINTE

FILED FOR RECORD OCONEE COUNTY, S.C. YREGISTER OF DEEDS

2003 APR 25 P 1: 03

12

THIS AMENDMENT TO THE DECLARATION OF COVENANTS, CONDITIONS AND RESTRICTIONS (this "Amendment") is made effective this 10th day of April, 2003 by the EMERALD POINTE OWNERS ASSOCIATION, INC. ("Declarant").

WITNESSETH

o de la companya de l

WHEREAS, CRESCENT RESOURCES, INC., a South Carolina Corporation has previously filed that certain Declaration of Covenants, Conditions, and Restrictions for Emerald Pointe in Book 739, at page 203 in the Office of the Clerk of Court for Oconee County, South Carolina (the "Declaration");

WHEREAS, the Declaration established certain covenants, conditions and restrictions and easements with respect to the property described therein;

WHEREAS, Article 12.3 of the Declaration provides that the covenants, conditions and restrictions of the Declaration may be amended at any time and from time to time by agreement signed by the Owners holding a majority of the votes appurtenant to the Lots which are subject to the Declaration;

WHEREAS, CRESCENT RESOURCES, INC. amended the Declaration on December 1, 1993 as recorded in Book 754, at page 63 and on April 11, 1994 as recorded in Book 767, at page 157 in the Office of the Clerk of Court for Oconee County, South Carolina;

WHEREAS, CRESCENT RESOURCES, INC. has relinquished control of the Association in accordance with the provisions of Article 4.3 of the Declaration;

WHEREAS, the Owners, by signed agreement desire to amend certain provisions of the Declaration in accordance with the provisions of Article 12.3 of the Declaration.

NOW, THEREFORE, the Owners hereby amend the Declaration as follows:

1. Article 8, Restrictions, Section 3, <u>Building Construction and Quality</u>, shall be amended to provide as follows:

All buildings and outbuildings erected upon any Lot shall be constructed of new material of good grade, quality and appearance and shall be constructed in a proper, workmanlike manner. No building shall be erected unless it is completely underpinned with a solid brick, concrete block, or poured concrete foundation. If a concrete block or poured concrete foundation is used, the exposed portion must be covered with brick, stone or stucco-like material. The exterior surface of any building shall not be of asbestos shingle siding, imitation brick or stoneroll

siding, or exposed concrete or cement blocks. The exterior surface of any garage, outbuilding or appurtenant structure or building erected on or located on any Lot shall be aesthetically compatible with, and of material and construction comparable in cost and design to, the exterior surface of the dwelling/residence located on said Lot. All buildings shall have roofs (except for dormers) of not less than 6 in 12 pitch and not less than 12 inch overhang, covered with slate, cedar shakes, tile or fiberglass shingles. Tin or rolled roofing material is not permitted. The exterior of all dwellings/houses and other structures must be completed within one (1) year after the commencement of construction, except where such completion is impossible due to strikes, fires, national emergency or natural calamities.

2. Article 8, Restrictions, Sections 4, <u>Temporary Structures: Structure Materials</u>, shall be amended to provide as follows:

No residence, building, or structure of a temporary nature shall be erected or allowed to remain on any Lot.

3. Article 8, Restrictions, Section 5, <u>Building Setback Lines</u>, shall be amended to provide as follows:

No building on any Lot (including any stoops, porches, or decks) shall be erected or permitted to remain within the front (street right-of-way) or side abutting right-of-way (for a corner Lot) building setback lines as noted on the Map (see Article I, Section 16). Notwithstanding any rear setback restriction noted on the Map, no building, including stoops, porches, decks, shall be erected or permitted to remain nearer than fifty (50) feet to the rear (waterside) lot line of any Lot adjoining the Waters of Lake Keowee. Piers and dock facilities are exempt from the rear setback restrictions provided they comply with the provisions set forth in Section 22 of this Article VIII. In the event any zoning or subdivision ordinance, floodway regulations, or other ordinance, law or regulation applicable to a Lot shall prescribe greater setbacks, then all buildings erected during the pendency of that zoning or subdivision ordinance, floodway regulations or other ordinance, law or regulations or other ordinance, law or regulation shall conform to said requirements.

4. Article 8, Restrictions, Section 11, <u>Fences and Walls</u>, shall be amended to provide as follows:

No wooden fence, or brick or stone wall may be erected nearer the front lot line of a Lot than the front face of the dwelling located on such Lot. In the case of a corner Lot, no side yard fence shall be located nearer than the side of the house facing the side street line. Exempt from these restrictions is split-rail fencing. Otherwise, no wooden from the Exempt from these restrictions is split-rail fencing. Otherwise, no wooden from the Exempt from these restrictions is split-rail fencing. Otherwise, no wooden from the Exempt from these restrictions is split-rail fencing. Otherwise, no wooden from the Exempt from these restrictions is split-rail fencing. Otherwise, no wooden from the Exempt from these restrictions is split-rail fencing. Otherwise, no wooden from the Board of Directors may issue a variance regarding height and/or openness in the case of a boundary line on the exterior perimeter of Emerald Pointe. Chain link or other metal fencing is not permitted, except that: (i) 2" x 4" metal mesh may be used with split rail fencing to contain animals or children within rear or side yards; and (ii) chain link or other metal fencing may be used upon the Amenity Area. Such fencing shall not have more

than seventy percent (70%) of any of its surface closed as viewed from a point on a line of sight perpendicular to the line of the fence.

5. Article 8, Restrictions, Section 12, <u>Signs</u>, shall be amended to provide as follows:

No signs of any kind may be displayed to the public view on any Common Area other than upon the Entrance Monument Easement as set forth in Section 10 above or as approved by the Board of Directors. No signs of any kind may be displayed to the public view on any Lot with the following exceptions which may not exceed 5 square feet in size or extend more than 3 feet above the ground:(a) one sign (on the Lot only) advertising the property for sale; and in the case of waterfront lots, one additional such sign may be placed near the waterfront; and (b) a builder/contractor and subcontractors may place advertising signs on the lot during the construction and sales period or maintenance; and (c) temporary political signs, which may be displayed for no more than 30 days prior to an election and must be removed within 5 days after an election; and (d) security/alarm signs. These restrictions shall never apply to permanent Entrance Monuments.

6. Article 8, Restrictions, Section 15, Offstreet Parking; Off-Water Boat Storage, shall be amended to provide as follows:

Each Lot owner shall provide a concrete or asphalt driveway which provides space for parking two automobiles off the street prior to the occupancy of any dwelling constructed on the Lot. No commercial vehicle shall be permitted to be parked within the public view, or view from adjoining Lot, other than service vehicles contracted by Lot owners to perform specific services. No vehicle under repair shall be parked upon or permitted to remain on any Lot or the Parking Area or any common property. No boat or boat on trailer may be parked, left, or stored within the public view. However, boats or boats on trailers may be temporarily stored on the owner's lot for maintenance or cleaning. Permission is required from the Board of Directors if the boat or boat on trailer shall remain over a 48-hour period. Small watercraft which are not combustion engine driven may be stored or secured on beach areas, provided they are maintained in good condition.

No trailer, mobile home, recreational vehicle, camper or boat shall be used as a residence.

All campers, motor homes and recreational vehicles must have a current license plate affixed and must be parked in an enclosed garage. All automobiles and non-commercial trucks must have a current license plate affixed and must be parked in a carport, enclosed garage, or on a concrete or asphalt driveway or in the Parking Area (when using the Amenity Area). Trailers of any type shall be kept substantially hidden from public view and not within the fifty foot (50') waterfront setback.

7. Article 8, Restrictions, Section 17, <u>Nuisances</u>, shall be amended to provide as follows:

No noxious or offensive trade or activity shall be carried on upon any Lot or in any residential dwelling or outbuilding, nor shall anything be done thereon which may be or become an annoyance or nuisance to the neighborhood. No substance, thing or material shall be kept upon any Lot that will emit foul or obnoxious odors, or that will cause any noise that will or might disturb the peace and quiet of the occupants of surrounding property. No animals, livestock (including swine of any kind), or poultry of any kind shall be raised, bred, or kept on any Lot or in any residential dwelling or outbuilding except that dogs, cats, or other household pets may be kept or maintained provided they do not become a nuisance, and are not kept, bred, or maintained for commercial purposes. The number of household pets kept or maintained shall not exceed three (3) in number except for newborn offspring of such household pets which are under nine (9) months in age, and turtles and fish, and constantly caged birds and small animals maintained inside the residence, unless such pets constitute an annoyance or hazard to the neighborhood.

8. Article 8, Restrictions, Section 22, <u>Docks, Piers and Boat Houses</u>, shall be amended to provide as follows:

<u>Docks and Piers</u>. The owner of any Lot adjoining the waters of Lake Keowee may construct one (1) dock, pier, or combined pier and dock, as determined by Duke Power Company and/or any governmental entity having jurisdiction at the time such improvements are to be constructed. Any waterfront improvement should have a low profile and open design to minimize obstruction of neighbors' views. Enclosed or two-level docks will not be allowed. Piers and docks shall be subject to approval by Duke Power Company and/or any governmental entity having jurisdiction at the time such improvements are made.

IN WITNESS THEREOF, Declarant has caused this Amendment to be duly executed by its officer the date first above written.

EMERALD POINTE OWNERS ASSOCIATION, INC.

By Satrina C (Jusdenniore)
President

WITNESSES:

Sinda 1. Sovelace First Witness

Kathlew A. Onich Second Witness

ATTEST:

BOOK 1276 PAGE 249

STATE OF SOUTH CAROLINA)	
)	ACKNOWLEDGEMENT
COUNTY OF OCONEE)	

I, the undersigned, a Notary Public for the State of South Carolina, do hereby certify that the President of the Emerald Pointe Owners Association, Inc. personally appeared before me this day and acknowledged the due execution of the foregoing instrument.

Witness my hand and seal this 10th day of April, 2003.

Notary Public for South Carolina (SEAL)

My Commission Expires: 1-29-07

LEWEY C. HAMMETT, JR., P.A.

Attorney at Law
2315 North Main Street
Suite 225
Anderson, South Carolina 29621

Lewey C. Hammett, Jr. ALSO ADMITTED IN ALABAMA

Telephone (864) 226-5006 Facsimile (864) 226-7002

hammett@estateplanningsc.com

May 2, 2003

Kris Myers 311 Amethyst Way Seneca, SC 29672

RE: Amendment to Declaration of Covenants, Conditions and Restrictions for Emerald Pointe

Dear Kris:

Please find enclosed the recorded Amendment to Declaration of Covenants, Conditions and Restrictions for Emerald Pointe. Said Amendment was filed with the Register of Deeds for Oconee County on April 25, 2003 in Book 1276 at Page 244.

Please feel free to contact me should you have any questions regarding this matter.

Very truly yours,

Lewey C. **/**lammett, .

LCHjr/db Enclosure

LEWEY C. HAMMETT, JR., P.A.

Attorney at Law
2315 North Main Street
Suite 225
Anderson, South Carolina 29621

Lewey C. Hammett, Jr. ALSO ADMITTED IN ALABAMA

Telephone (864) 226-5006 Facsimile (864) 226-7002

hammett@estateplanningsc.com

April 23, 2003

Kris Myers 311 Amethyst Way Seneca, SC 29672

RE: Amendment to Declaration of Covenants, Conditions

and Restrictions for Emerald Pointe

Dear Kris:

This confirms our telephone conversation on April 23, 2003, whereby you advised me that you and your Board for Emerald Pointe had double and triple checked the previously recorded Covenants and Amendments thereto for Emerald Pointe. This confirms the acknowledgement by you that the Board for Emerald Pointe was responsible for typing the amendment dated April 10, 2003 and disclosing in that amendment the previous recordings of the original Covenants and amendments thereto.

Please feel free to contact me should you have any questions regarding this matter.

Very truly yours,

₋ewey C. Hammett, Jr.

LCHjr/db

LEWEY C. HAMMETT, JR., P.A.

Attorney at Law
2315 North Main Street
Suite 225
Anderson, South Carolina 29621

Lewey C. Hammett, Jr. ALSO ADMITTED IN ALABAMA

Telephone (864) 226-5006 Facsimile (864) 226-7002

hammett@estateplanningsc.com

April 23, 2003

Register of Deeds 415 Pine Street Walhalla, SC 29691

RE: Amendment to Declaration of Covenants, Conditions and Restrictions for Emerald Pointe

Dear Sir or Madam:

Please find enclosed one (1) original Amendment to Declaration of Covenants, Conditions and Restrictions for Emerald Pointe. Also, enclosed is my check # 4166 in the amount of \$12.00 for the filing fee. Please record the Amendment and return it to my office in the enclosed self-addressed, stamped envelope.

Please feel free to contact me should you have any questions regarding this matter.

Very truly yours,

Lewey C. Hammett, Jr.

LCHjr/db

Enclosures

CC:

Kris Myers (w/out enclosures)

311 Amethyst Way Seneca, SC 29672

BOOK 1303/AGE 352

COVENANTS, CONDITIONS AND RESTRICTIONS
FOR EMERALD POINTE

CONFE COUNTY, S.C.
REGISTER OF DEEDS

2003 SEP 29 P 2: 0-

THIS AMENDMENT TO THE DECLARATION OF COVENANTS, CONDITIONS AND RESTRICTIONS (this "Amendment") is made effective this 19 day of September, 2003 by the EMERALD POINTE OWNERS ASSOCIATION, INC. ("Declarant").

WITNESSETH

WHEREAS, CRESCENT RESOURCES, INC., a South Carolina Corporation has previously filed that certain Declaration of Covenants, Conditions, and Restrictions for Emerald Pointe in Book 739, at page 203 in the Office of the Clerk of Court for Oconee County, South Carolina (the "Declaration");

WHEREAS, the Declaration established certain covenants, conditions and restrictions and easements with respect to the property described therein;

WHEREAS, Article 12.3 of the Declaration provides that the covenants, conditions and restrictions of the Declaration may be amended at any time and from time to time by agreement signed by the Owners holding a majority of the votes appurtenant to the Lots which are subject to the Declaration;

WHEREAS, CRESCENT RESOURCES, INC. amended the Declaration on December 1, 1993 as recorded in Book 754, at page 63 and on April 11, 1994 as recorded in Book 767, at page 157 in the Office of the Clerk of Court for Oconee County, South Carolina;

WHEREAS, CRESCENT RESOURCES, INC. has relinquished control of the Association in accordance with the provisions of Article 4.3 of the Declaration;

WHEREAS, the Owners, by and through Emerald Pointe Owners Association, Inc., amended the Declaration on the 25th Day of April 2003 as recorded in Book 1276, at page 244 in the Office of the Clerk of the Court for Oconee County, South Carolina;

WHEREAS, the Owners, by signed agreement desire to amend a certain provision of the Declaration in accordance with the provisions of Article 12.3 of the Declaration.

NOW, THEREFORE, the Owners hereby amend the Declaration as follows:

1. Article 8, Restrictions, Section 11, <u>Fences and Walls</u>, shall be amended to provide as follows:

No wooden fence, or brick or stone wall may be erected nearer the front lot line of a Lot than the front face of the dwelling located on such Lot. In the case of a

corner Lot, no side yard fence shall be located nearer than the side of the house facing the side street line. Exempt from these restrictions is split-rail fencing. Otherwise, no wooden fences, or brick or stone walls greater than six (6) feet in height are permitted except the Board of Directors may issue a variance regarding height and/or openness in the case of a boundary line on the exterior perimeter of Emerald Pointe. Chain link or other metal fencing is not permitted, except that: (i) 2" x 4" metal mesh may be used with split rail fencing to contain animals or children within rear or side yards; and (ii) chain link or other metal fencing may be used upon the Amenity Area. No fencing shall have more than seventy percent (70%) of any of its surface closed as viewed from a point on a line of sight perpendicular to the line of the fence, except Board issued variances for exterior perimeter fencing.

IN WITNESS THEREOF, Declarant has caused this Amendment to be duly executed by its officer the date first above written.

EMERALD POINTE OWNERS ASSOCIATION, INC.

By: Dragidant

WITNESSES:

Sinds T. Bovelers

Second Witness

Joan Keick Secretary

ATTEST:

Page 3 of 4

BOOK 1303 PAGE 355

STATE OF SOUTH CAROLINA)	
)	ACKNOWLEDGEMENT
COUNTY OF OCONEE)	

I, the undersigned, a Notary Public for the State of South Carolina, do hereby certify that the President of the Emerald Pointe Owners Association, Inc. personally appeared before me this day and acknowledged the due execution of the foregoing instrument.

Witness my hand and seal this 19th day of September, 2003.

ublic for South Carolina mission Expires: Quy 9, 2009